

Commercial Real Estate Services, Worldwide.

For Sale Industrial Land Sites



830 Miller Road

Plainwell, Michigan 49080

Property Features

- Flexible site sizes available from 5 acres up to 52.5 acres
- Industrial zoning and located just north of the existing Plainwell Industrial Park
- 37 miles to Grand Rapids and 12 miles to Kalamazoo
- Level topography
- Easy access to interstate highway system; Less than 2 miles away from US-131 and less than 1 mile away to M-89
- · See agent for utility and infrastructure details
- Phase I on file
- Development ready community



For more information please contact:

Bailey Witt

+1 269 459 0433 direct +1 269 806 1882 cell baileyw@naiwwm.com Kara Schroer, CCIM

+1 269 459 0435 direct +1 269 569 0953 cell karas@naiwwm.com

1803 Whites Rd, Suite 2 Kalamazoo, Michigan 49008 +1 269 459 0433 naiwwm.com

The information contained herein has been given to us by the owner of the property or other sources we deem reliable, we have no reason to doubt its accuracy, but we do not guarantee it. All information should be verified prior to purchase or lease.

Asset Overview

More Than An Address

Vacant industrial lots available for sale in the City of Plainwell's expanded Industrial Park located at 8th Street, Miller Road and Lincoln Parkway. Lot sizes may be modified to fit user needs. Priced from \$25,000 to \$35,000 per acre. Easy access to interstate highway systems. Less than 1 mile from M-89 and 2 miles east of US-131. See agent for utility and infrastructure details.

Site Specifications

2022 Est. Demographics

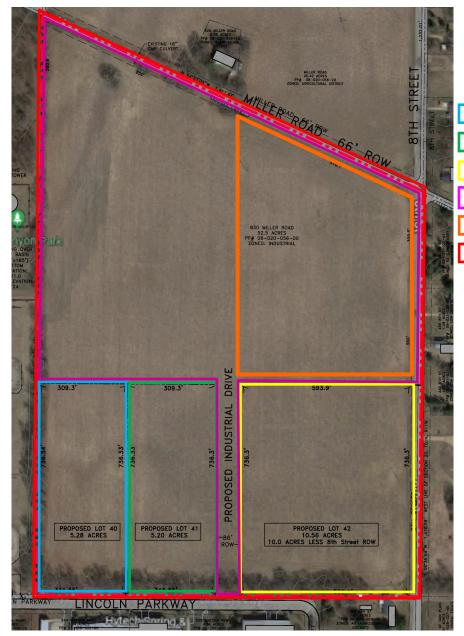
| Acreage | +/- 52.5 Acres | Distance | 1 Mile | 3 Miles | 5 Miles |
|-----------------|-------------------|-------------------|----------|--|----------|
| Lot Dimensions | 1,175' x 2,000' | Population | 1,613 | 9,854 | 21,024 |
| Parcel Number | 55-020-056-00 | Households | 662 | 3,885 | 8,238 |
| Municipality | City of Plainwell | Average HH Income | \$89,961 | \$81,970 | \$83,488 |
| Zoning | M-2 | | | \$81,970 \$85,488 *Statistics according to ESRI.com | |
| Future Land Use | Industrial | | | | |





Availabilities & Pricing

Industrial Land Sites – 830 Miller Rd Plainwell, Michigan



Availabilities*

| Site | Acres | Price Per Acre | Price |
|---------------|-------|-------------------|-------------|
| Lot 40 | 5.28 | \$35,000 | \$184,800 |
| Lot 41 | 5.20 | \$35,000 | \$182,000 |
| Lot 42 | 10.56 | \$35,000 | \$369,600 |
| Lot A + drive | 31.46 | \$25 <i>,</i> 000 | \$786,500 |
| Part of Lot A | 15 | \$30,000 | \$450,000 |
| Entire Parcel | 52.5 | \$29,000 | \$1,522,900 |

Utility Information

| Electric | Available |
|-------------|-----------|
| Natural Gas | Available |
| Telephone | Available |
| Sewer | Available |
| Water | Available |
| | |

*Buyer should investigate utility connections.



Availabilities*

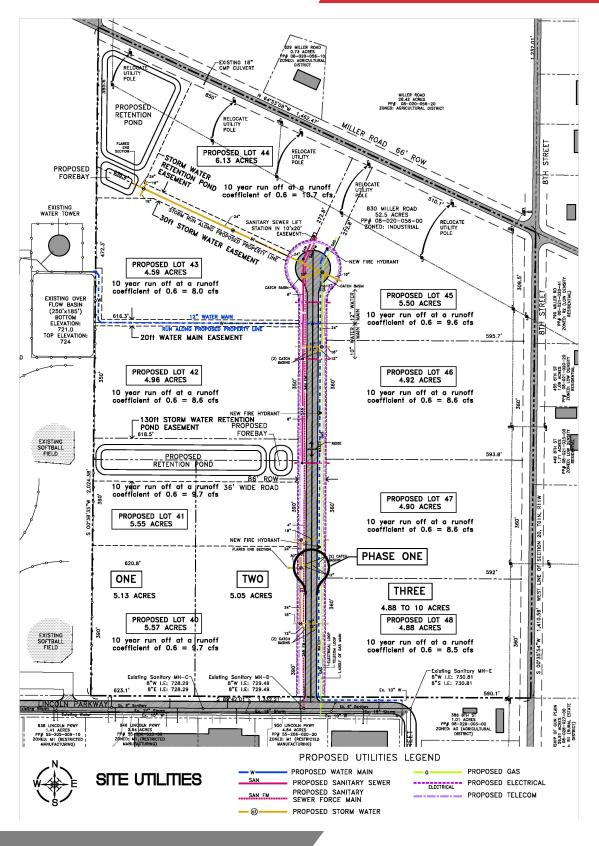
| Site | Acres | Price Per Acre | Price |
|---------------|-------|----------------|-------------|
| Lot 40 | 5.28 | \$35,000 | \$184,800 |
| Lot 41 | 5.20 | \$35,000 | \$182,000 |
| Lot 42 | 10.56 | \$35,000 | \$369,600 |
| Lot A + drive | 31.46 | \$25,000 | \$786,500 |
| Part of Lot A | 15 | \$30,000 | \$450,000 |
| Entire Parcel | 52.5 | \$29,000 | \$1,522,900 |





Proposed Utilities

Industrial Land Sites – 830 Miller Rd Plainwell, Michigan



Wisinski of West Michigan

Photos

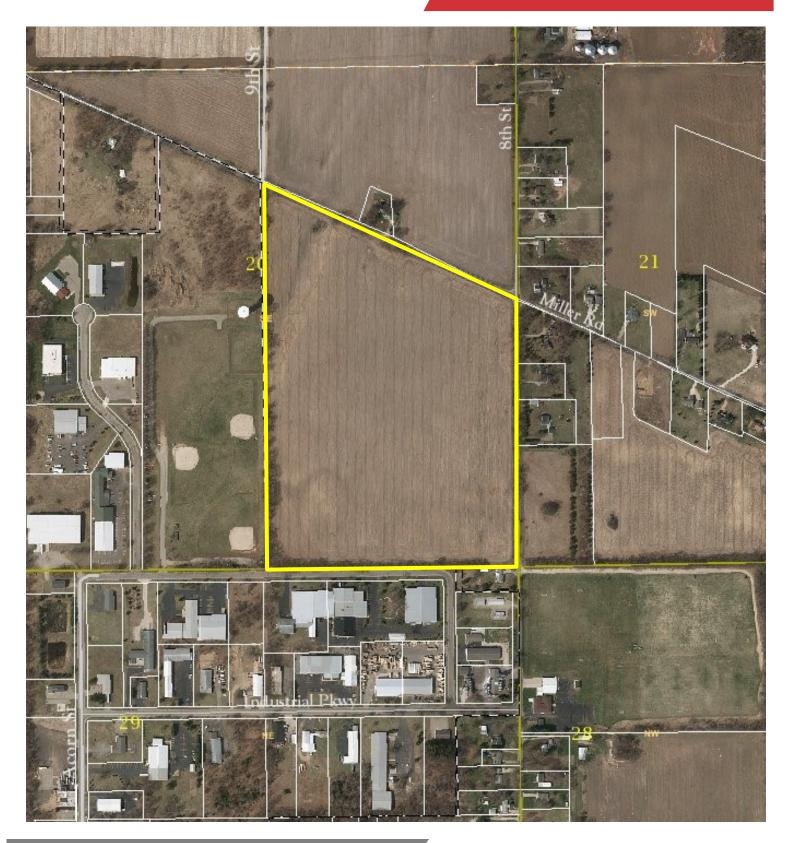
Industrial Land Sites – 830 Miller Rd Plainwell, Michigan





GIS Aerial

Industrial Land Sites – 830 Miller Rd Plainwell, Michigan





Aerial Overview

Industrial Land Sites – 830 Miller Rd Plainwell, Michigan

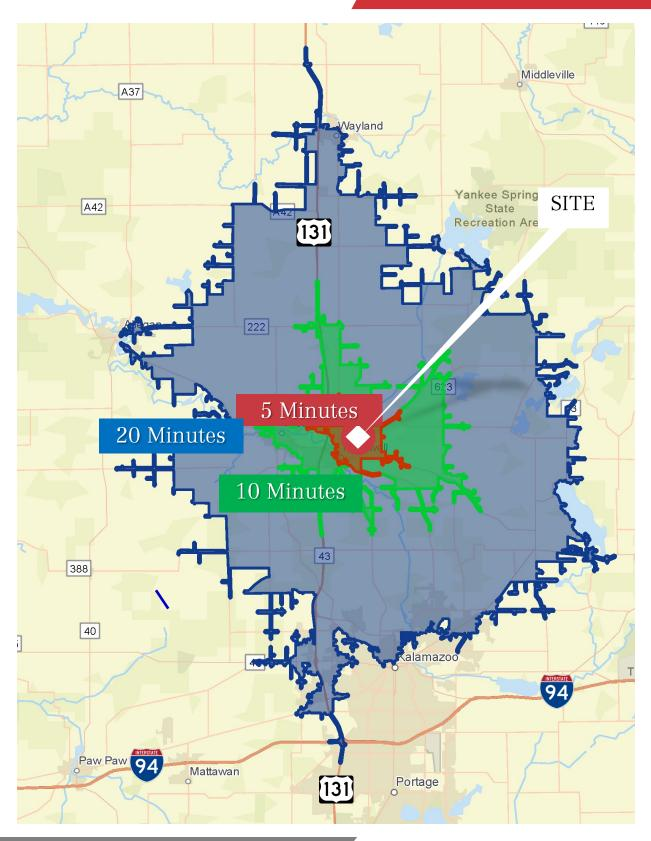


Thayer Ave.



Drive Time Map

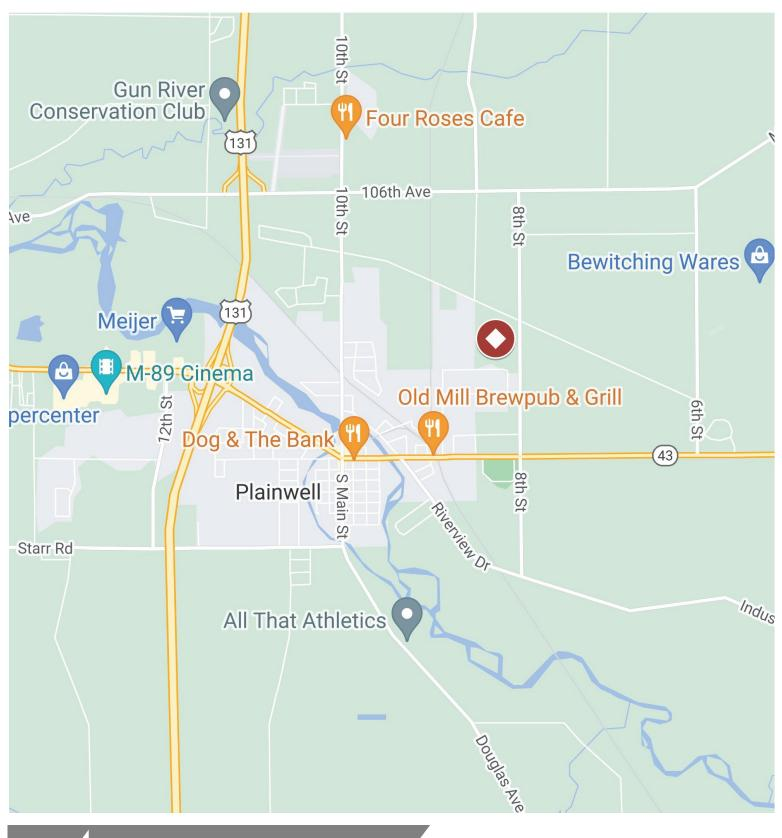
Industrial Land Sites – 830 Miller Rd Plainwell, Michigan





Property Location

Industrial Land Sites – 830 Miller Rd Plainwell, Michigan

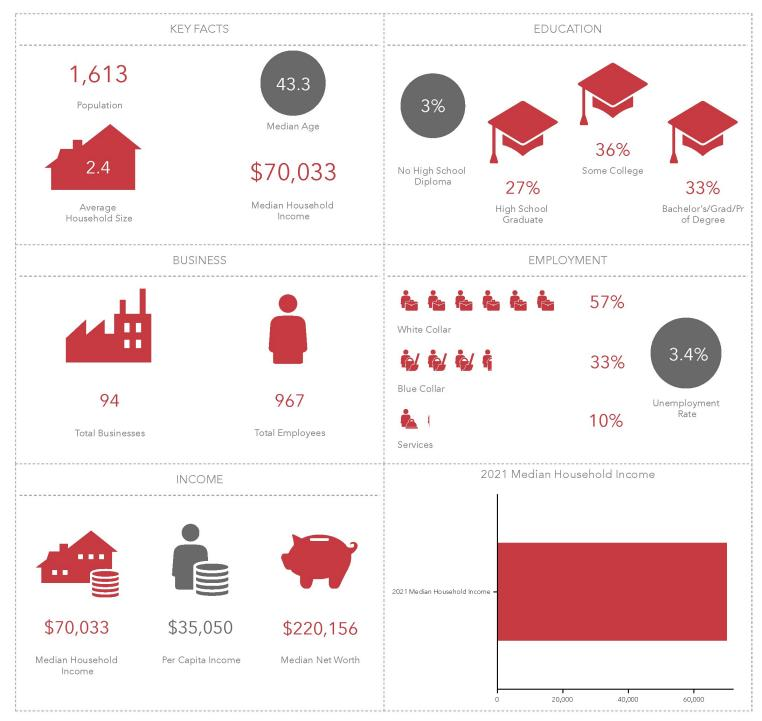


Wisinski of West Michigan Commercial Real Estate Services, Worldwide.

Demographic Information

Industrial Land Sites—830 Miller Rd Plainwell, Michigan

1-Mile



This infographic contains data provided by Esri, Esri and Data Axle. The vintage of the data is 2022, 2027.

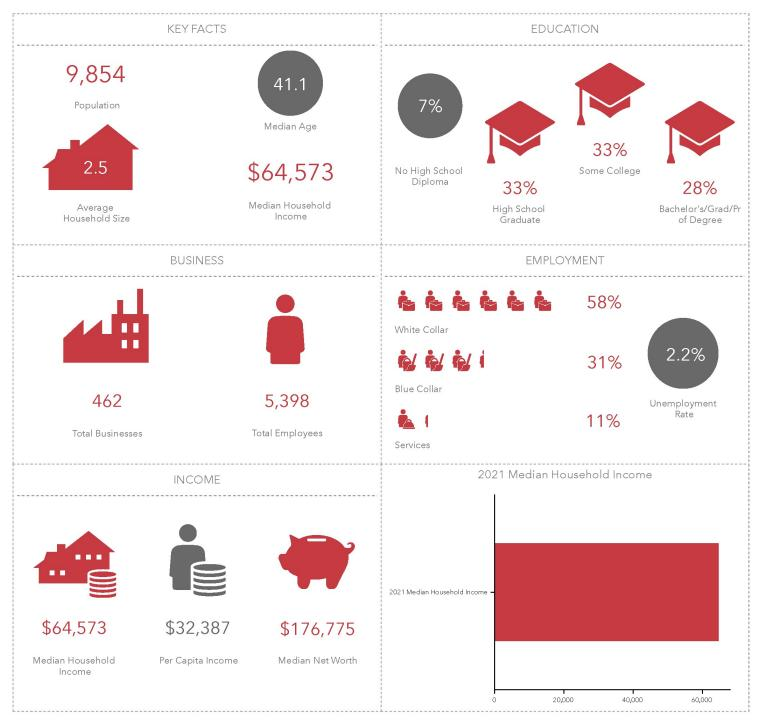
© 2021 Esri



Demographic Information

Industrial Land Sites—830 Miller Rd Plainwell, Michigan

3-Mile



This infographic contains data provided by Esri, Esri and Data Axle. The vintage of the data is 2022, 2027.

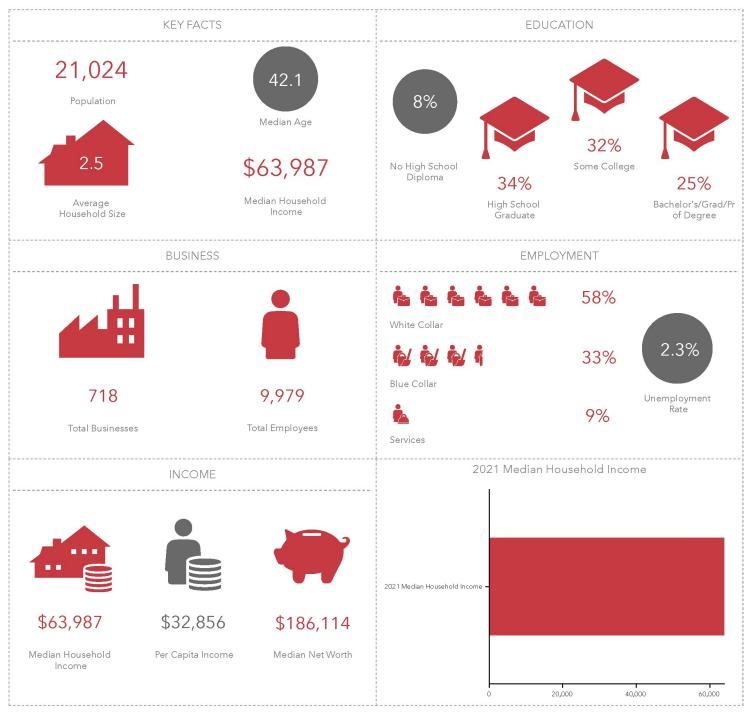
© 2021 Esri



Demographic Information

Industrial Land Sites—830 Miller Rd Plainwell, Michigan

5-Mile



This infographic contains data provided by Esri, Esri and Data Axle. The vintage of the data is 2022, 2027.

© 2021 Esri

