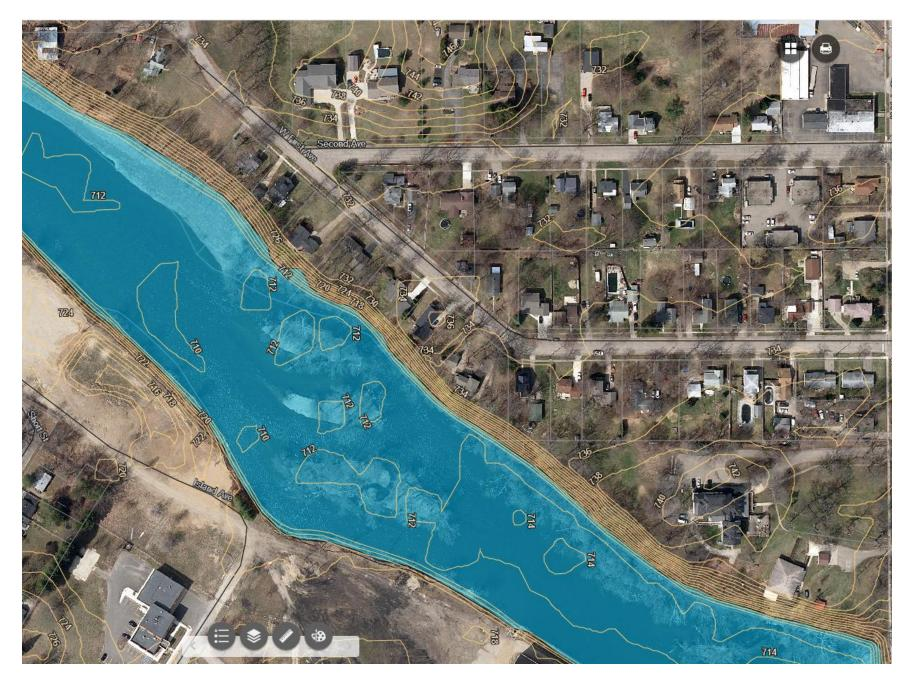
Northwest Section of City – Proposed FEMA Flood Plain Map, 2020



First Avenue/N. Main – Proposed FEMA Flood Plain Map, 2020



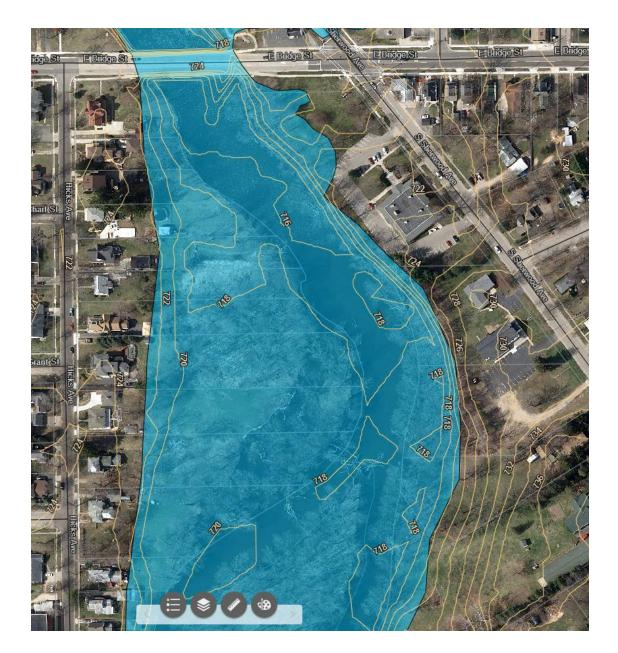
N. Sherwood/Cushman/Bannister St– Proposed FEMA Flood Plain Map, 2020



N. Sherwood/Floral/E. Bridge St– Proposed FEMA Flood Plain Map, 2020



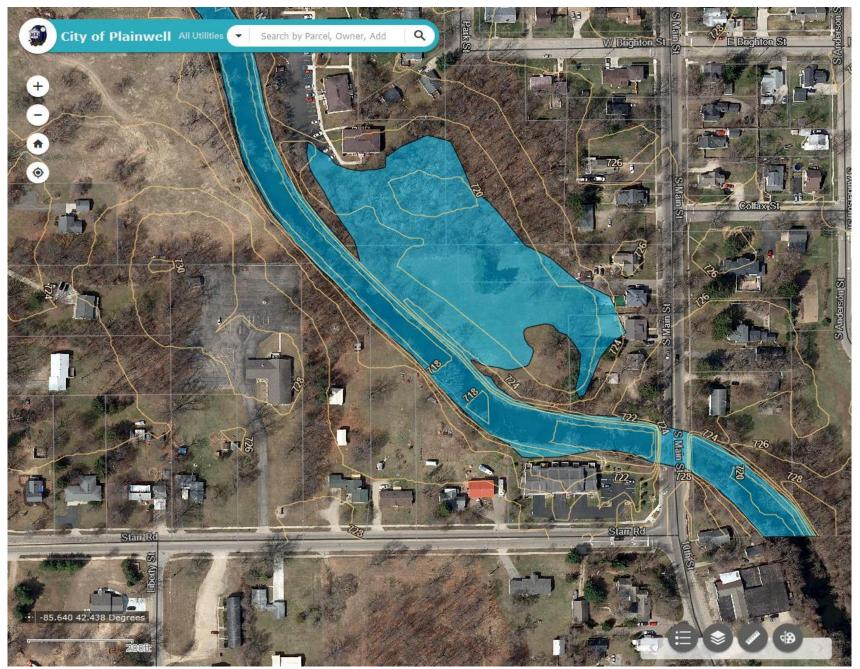
S. Sherwood/Hicks St.(northern portion) – Proposed FEMA Flood Plain Map, 2020



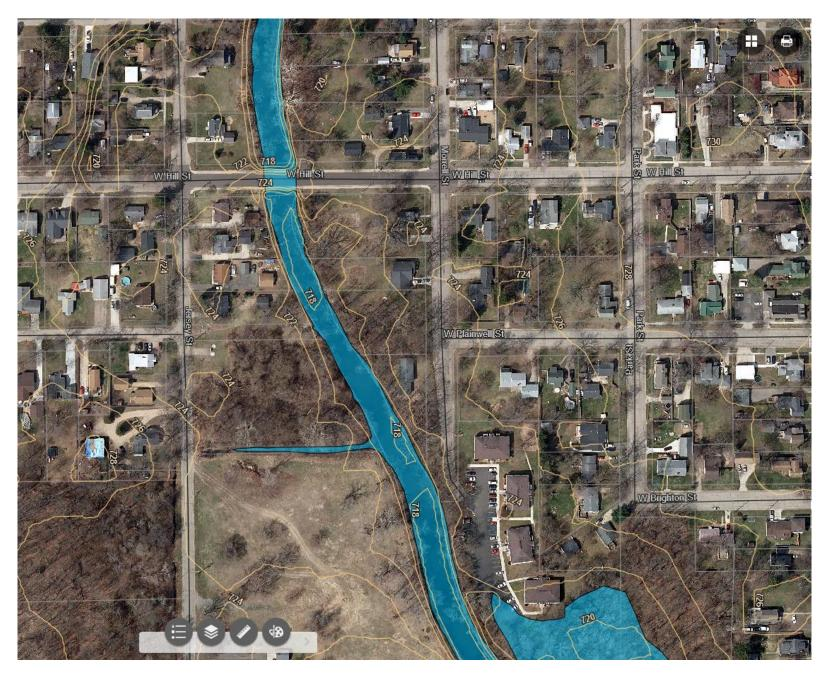
Southern Portion of Hicks St. – Proposed FEMA Flood Plain Map, 2020



Portions of South Main/Starr Rd. – Proposed FEMA Flood Plain Map, 2020



Portions of Jersey/Morrell/Hill St.. – Proposed FEMA Flood Plain Map, 2020



Portions of W. Chart/W. Bridge/Allegan St. – Proposed FEMA Flood Plain Map, 2020

