### City of Plainwell

Brad Keeler, Mayor Lori Steele, Mayor Pro-Tem Todd Overhuel, Council Member Roger Keeney, Council Member Randy Wisnaski, Council Member



<u>Department of Administration Services</u> 211 N. Main Street Plainwell, Michigan 49080 Phone: 269-685-6821 Fax: 269-685-7282 Web Page Address: www.plainwell.org

"The Island City"

AGENDA

City Council Tuesday, May 26, 2020 7:00PM

### MEETING HELD VIRTUALLY ON ZOOM

To join this Zoom Meeting:

By phone: 1+(312) 626-6799

Online:

https://us02web.zoom.us/j/88905871800?pw d=b0EzUFJWZDJnZVduYVhXR0JHYmVSQT09

- 1. Call to Order
- 2. Invocation
- 3. Pledge of Allegiance
- 4. Roll Call
- 5. **Approval of Minutes/Summary** May 11, 2020 Regular Meeting
- 6. General Public Comments
- 7. County Commissioner Report
- 8. Agenda Amendments
- 9. Mayor's Report
- 10. Recommendations and Reports:

### A. Resolution 2020-12 – Brownfield Redevelopment Loan

Council will consider adopting a resolution approving acceptance of a Brownfield Redevelopment Loan related to the Mill Demolition Project.

- **11. Communications:** The April 2020 Water Renewal Report.
- 12. Accounts Payable \$57,568.44
- 13. Public Comments
- 14. Staff Comments
- 15. Council Comments
- 16. Adjournment

Note: All public comment limited to two minutes, when recognized please rise and give your name and address

### MINUTES Plainwell City Council May 11, 2020

- 1. Mayor Keeler called the regular meeting to order at 7:04 PM on the Zoom Virtual Meeting Application.
- 2. Pledge of Allegiance was given by all present.
- 3. Roll Call: Present: Mayor Keeler, Mayor Pro Tem Steele, Councilmember Keeney and Councilmember Wisnaski. Absent: Councilmember Overhuel.
- 4. Approval of Minutes/Summary:

A motion by Steele, seconded by Wisnaski, to accept and place on file the Council Minutes and Summary of the 04/27/2020 regular meeting. On voice vote, all voted in favor. Motion passed.

- 5. Public Comments: None.
- 6. County Commissioner Report: None.
- 7. Agenda Amendments: None.
- 8. Mayor's Report: Mayor Keeler thanked the Public Works Department for their hard work in keeping the town looking so great.
- 9. Recommendations and Reports:
  - **A.** Director Bomar reported additional costs incurred associated to damage to one (1) public safety patrol vehicles from the April 7, 2020 hailstorm. The insurance adjustor on April 10 reviewed the claim for H&H Auto Body to do the work. On April 13, Council approved the originally estimated costs. The 2018 Police Cruiser was repaired at a total cost of \$7,992.17, requiring a change order to the originally approved estimate of \$4,096.32. The insurance company has reported that it will cover the additional cost under the original claim.

A motion by Wisnaski, seconded by Steele, to approve a change order for \$3,895.85 to cover additional costs to repair one (1) Public Safety vehicle damaged during the April 7, 2020 hail storm, with H&H Auto Body. On a voice vote, all in favor. Motion passed.

### 10. Communications:

A. A motion by Steele, seconded by Wisnaski, to accept and place on file the March 2020 Public Safety Report and the April 2020 Investment and Fund Balance Reports. On a voice vote, all in favor. Motion passed.

### 11. Accounts Payable:

A motion by Wisnaski, seconded by Steele, that the bills be allowed and orders drawn in the amount of \$63,285.74 for payment of same. On a roll-call vote, all in favor. Motion passed.

### 12. Public Comments: None.

### 13. Staff Comments:

Community Development Manager Siegel reported that the Downtown businesses are doing what they can and that she's holding weekly calls with each of them. A recent survey sent to the businesses resulted in sixteen (16) responses, with some businesses reporting excellent sales (Ace and Joe's). She also noted that the plans for 127 S. Main are still in progress.

Superintendent Nieuwenhuis reported that flower plantings will be done by DPW staff as the normal city-wide planting day cannot be done given health restrictions in place at this time.

Superintendent Pond reported that masks may be available through the Michigan Water Environment Foundation.

Public Safety Director Bomar reported that the patrol vehicle ordered in January 2020 may not be in service until July. He also noted a partnership with Gun Plain Fire to give a Patrol Parade celebrating birthdays for community residents who cannot have normal parties during this time.

Clerk/Treasurer Kelley reported having worked the May 5, 2020 election at the City of Otsego working with two other city clerks and is now preparing for the August 4, 2020 election. He confirmed that City Council Nominating Petitions will be due no later than 4pm on Tuesday July 21, 2020 to be compliant with new State Law and that the nominating packets should be available by the end of May. He also reported working on the 2020/2021 budget.

City Manager Wilson reported working on grant applications for street projects including the Old Orchard and Acorn Street. He also noted that the attorney is working on the contract language for the Mill Demolition Project and a resolution for a related loan application. He reported the Mill Demolition Project documents should be ready for the next Council Meeting.

### 14. Council Comments:

Mayor Pro Tem Steele and Council Member Wisnaski thanked various city departments for their works.

Council Member Keeney expressed concerns about some encampments in the woods near Drug & Lab, which is being investigated by Public Safety.

### 15. Adjournment:

A motion by Steele, seconded by Overhuel, to adjourn the meeting at 7:29PM. On voice vote, all voted in favor. Motion passed.

Minutes respectfully submitted by, Brian Kelley City Clerk/Treasurer

MINUTES APPROVED BY CITY COUNCIL
May 25, 2020

Brian Kelley



### SUMMARY Plainwell City Council May 11, 2020

- 1. Mayor Keeler called the regular meeting to order at 7:04 PM in Council Chambers on the Zoom Online Meeting Platform.
- 2. Pledge of Allegiance was given by all present.
- 3. Roll Call: Present: Keeler, Steele, Keeney and Wisnaski. Absent: Overhuel.
- 4. Approved Minutes/Summary of the 04/27/2020 regular meeting.
- 5. Approved a change order for \$3,895.85 to cover additional costs to repair one (1) Public Safety vehicle, damaged during the April 7, 2020 hail storm, with H&H Auto Body.
- 6. Accepted and placed on file the March 2020 Public Safety Report and the April 2020 Investment and Fund Balance Reports.
- 7. Approved Accounts Payable for \$63,285.74.
- 8. Adjourned the meeting at 7:29 pm.

Submitted by, Brian Kelley City Clerk/Treasurer

### CITY OF PLAINWELL COUNTY OF ALLEGAN STATE OF MICHIGAN RESOLUTION NO. 2020-12

A RESOLUTION TO APPROVE ACCEPTANCE OF A BROWNFIELD REDEVELOPMENT LOAN BY THE CITY OF PLAINWELL PURSUANT TO AND IN ACCORDANCE WITH THE PROVISIONS OF ACT 381 OF THE PUBLIC ACTS OF THE STATE OF MICHIGAN OF 1996, AS AMENDED.

Council Member	_, offered the following resolution and moved for
its adoption, seconded by Council Member	<u>.</u>

WHEREAS, the Plainwell City Council, at its regularly scheduled meeting of November 29, 2010 adopted a Brownfield Plan (the "Plan") for the former Plainwell Paper Mill property, which includes property located at 224 Allegan Street, Plainwell, Michigan, 49080, (the "Site"), in accordance with the provisions of the Brownfield Redevelopment Financing Act, being Act 381 of the Public Acts of the State of Michigan of 1996; and

**WHEREAS**, the Plan allows the Plainwell Brownfield Authority ("Authority") to capture tax increment revenues generated from the Site through redevelopment activities; and

WHEREAS, the City of Plainwell (the "City") has determined several of the structures located at the site are a health and safety concern, blighted, in need of environmental abatement and are an impediment to redevelopment; and

**WHEREAS**, the City has applied for a Community Development Block Grant (CDBG) through the Michigan Economic Development Corporation ("MEDC"); and

**WHEREAS**, the City has been approved for a CDBG in an amount not to exceed \$5.1 million in order to remove blighted structures and conduct environmental abatement activities with a required 10% match; and

WHEREAS, the Michigan Department of Environment, Great Lakes, and Energy ("EGLE") has reviewed a project proposal submitted by the Authority and communicated its interest in supporting the project by inviting the Authority to formally apply for a Brownfield Loan; and

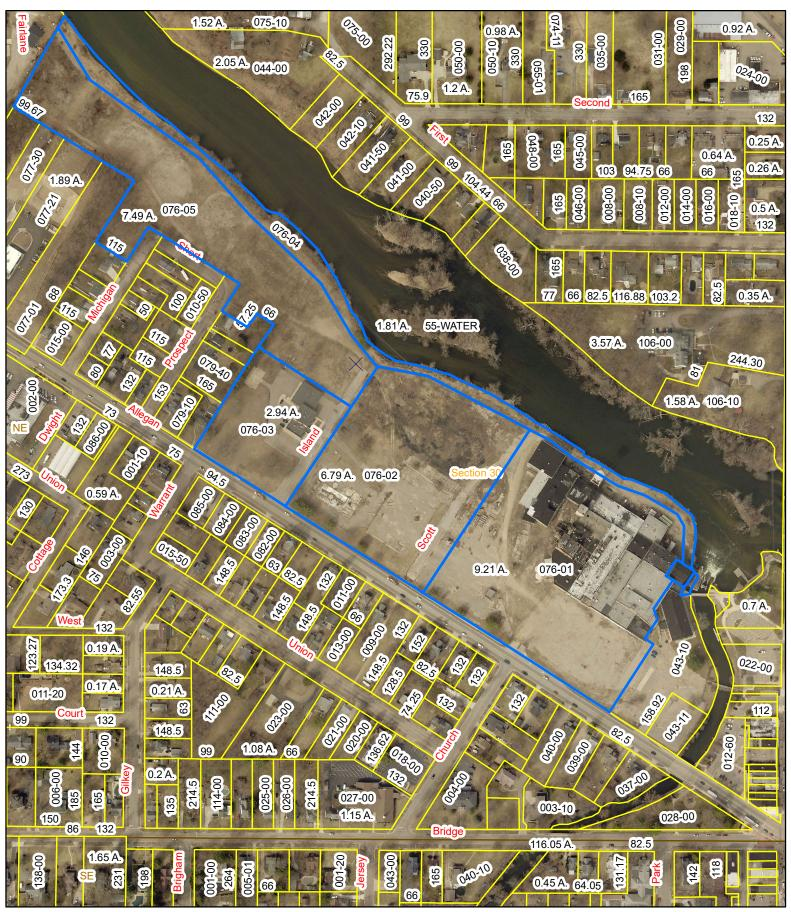
**WHEREAS**, the City has reviewed the Brownfield Loan Application relating to the redevelopment project property, requesting \$600,000 in loan funds, and the City has determined that it is financially able and willing to accept a loan up to \$600,000 secured by the City's annual revenue sharing payments.

### NOW, THEREFORE, BE IT RESOLVED AS FOLLOWS:

- 1. Acceptance of Loan Funds. The City herby expresses its willingness to accept and its commitment to repay a loan of up to \$600,000 which is secured through its annual revenue sharing payments. The funds will be issued to and managed by the City.
- 2. Severability. Should any section, clause or phrase of this Resolution be declared by the courts to be invalid, the same shall not affect the validity of this Resolution as a whole nor any part thereof other than the part so declared invalid.
- 3. Repeals. All resolutions or parts of resolutions in conflict with any of the provisions of this Resolution are hereby repealed.
- 4. Effectiveness. This Resolution shall become effective immediately upon it adoption.

YEAS: Council Members:
NAYS: Council Members:
ABSTAIN: Council Members:
ABSENT: Council Members:
ADOPTED this 26th day of May, 2020  Signed: Brian Kelley, City Clerk
CERTIFICATION
I, Brian Kelley, the duly appointed clerk of the City of Plainwell hereby certify the foregoing is a true and complete copy of a resolution adopted by the Plainwell City Council at a meeting held May 26, 2020 in compliance with state law. The minutes of the meeting were kept and will be or have been made available as required by law.
Signed: Brian Kelley, City Clerk

### 2019 Parent Parcels: 55-030-076-00 2020 Child Parcels: 55-030-076-01 through 076-06



Parcel lines are a representation for tax purposes only. They are not survey quality and should not be used as such.

City of Plainwell Section 30

in = 300 ft

Date: 1/21/2020 By: Ian C. Noyes



Parcel: 55-030-076-01
Owner's Name: CITY OF PLAINWELL
Property Address: 180 MICHIGAN AV

PLAINWELL, MI 49080

**Liber/Page:** 3030/921 **Created:** 01/21/2020 **Split:** 01/21/2020 **Active:** Active

Public Impr.: None Topography: None

Mailing Address: Description:

CITY OF PLAINWELL 211 N MAIN ST PLAINWELL MI 49080

None

COM E 1/4 COR TH N 57DEG24'47" W 454.61' TH N 32DEG35'13" E 33' TH N 57DEG24'47" W 237.82' TO POB TH CONT N 57DEG24'47" W 692.59' TH N 33DEG20'05" E 608.68' TH S 62DEG16'25" E 71.89' TH S 52DEG46'09" E 96.23' TH S 58DEG48'47" E 159.21' TH S 70DEG40'22" E 89.63' TH S 60DEG04'50" E 117.22' TH S 29DEG38'27" E 42.46' TH S 02DEG14'00" W 117.13' TH N 57DEG33'00" W 23.98' TH S 32DEG27'00" W 68.51' TH S 59DEG17'05" E 21.38' TH S 32DEG46'38" W 76.55' TH S 57DEG13'22" E 0.5' TH S 16DEG43'01" E 0.58' TH S 32DEG46'38" W 36.68' TH S 16DEG54'01" E

**Current Class:** 

School:

Previous Class: Gov. Unit: MAP #

Neighborhood:

005.New Class - 005 005.New Class - 005 55 PLAINWELL CITY PL 76 (180 MICH)

03010 PLAINWELL SCHOOL

35.77′ TH S 32DEG25′12″ W 70.23′ TH S 57DEG16′33″ E 32.42′ TH S 32DEG50′51″ W 240.96′ TO POB 9.21 A. M/L SEC 30 T1N R11W (2020).

SPLIT/COMBINED ON 01/21/2020 FROM 55-030-076-00;

Most Recen None Found	t Sale Inforn	nation ————				
None Found	t Permit Info					
2020 S.E.V.:	0	2020 Taxable:	0	Lot Dimensions:		
2019 S.E.V.:	0	2019 Taxable:	0	Acreage:	0.00	
Zoning:		Land Value:	0	Frontage:	0.0	
PRE:	0.000	Land Impr. Value:	0	Average Depth:	0.0	
<b>Improveme</b>	nt Data —					

Image	 	 

005.New Class - 005 005.New Class - 005 55 PLAINWELL CITY PL 76 (180 MICH)

03010 PLAINWELL SCHOOL

**Current Class:** 

**Previous Class:** Gov. Unit: MAP #

Neighborhood:

School:

\*\*\*Information herein deemed reliable but not guaranteed\*\*\*

Parcel: 55-030-076-02 **Owner's Name:** CITY OF PLAINWELL 180 MICHIGAN AV **Property Address:** 

PLAINWELL, MI 49080

3030/921 **Created:** 01/21/2020 Liber/Page: 01/21/2020 Split: Active: Active

**Public Impr.:** None Topography: None

**Improvement Data** 

None

**Mailing Address: Description:** 

CITY OF PLAINWELL COM E 1/4 COR TH N 57DEG24'47" W 454.61' TH N 32DEG35'13" E 33' TH N 57DEG24'47" W 930.41' TO POB TH N 33DEG20'05" E 608.68' TH N 62DEG16'25" W 359.55' TH N 79DEG19'15" W 163.64' TH S 33DEG20'05" W 150.16' TH S 33DEG20'05" W 367' TH S 57DEG24'47" E 508.88' TO POB 6.77 A. M/L SEC 30 T1N R11W (2020). 211 N MAIN ST

PLAINWELL MI 49080

SPLIT/COMBINED ON 01/21/2020 FROM 55-030-076-00;

Most Recen None Found	t Sale Inforn	mation ————				
Most Recen	t Permit Info	ormation ———				
None Found						
Physical Pro	perty Chara	cteristics ———				
2020 S.E.V.:	0	2020 Taxable:	0	Lot Dimensions:		
2019 S.E.V.:	0	2019 Taxable:	0	Acreage:	0.00	
Zoning:		Land Value:	0	Frontage:	0.0	
PRE:	0.000	Land Impr. Value:	0	Average Depth:	0.0	

Tmaga			
Image	]		

Parcel: 55-030-076-03
Owner's Name: CITY OF PLAINWELL
Property Address: 180 MICHIGAN AV

PLAINWELL, MI 49080

Liber/Page:3030/921Created:01/21/2020Split:01/21/2020Active:Active:

Public Impr.: None Topography: None

PLAINWELL MI 49080

Mailing Address: Description:

CITY OF PLAINWELL COM E 211 N MAIN ST 57DEG

COM E 1/4 COR TH N 57DEG24'47" W 454.61' TH N 32DEG35'13" E 33' TH N 57DEG24'47" W 1439.29' TO POB TH N 57DEG24'47" W 341.83' TH N 33DEG20'05" E 367' TH S 57DEG24'47" E 341.83' TH S 33DEG20'05" W 367' TO POB 2.88 A.

**Current Class:** 

Previous Class: Gov. Unit: MAP #

Neighborhood:

School:

005.New Class - 005 005.New Class - 005 55 PLAINWELL CITY PL 76 (180 MICH)

03010 PLAINWELL SCHOOL

M/L SEC 30 T1N R11W (2020).

SPLIT/COMBINED ON 01/21/2020 FROM 55-030-076-00;

<b>Most Recent</b>	t Sala Infor	mation			
None Found	t Sale Illion	mation			
Most Recent	t Permit Inf	ormation ———			
<b>Physical Pro</b>	perty Chara	acteristics ————			
2020 S.E.V.:	0	2020 Taxable:	0	Lot Dimensions:	
2019 S.E.V.:	0	2019 Taxable:	0	Acreage:	0.00
Zoning:		Land Value:	0	Frontage:	0.0
PRE:	0.000	Land Impr. Value:	0	Average Depth:	0.0

None

**Improvement Data** 

mage			

Parcel: 55-030-076-04 **Owner's Name:** CITY OF PLAINWELL 180 MICHIGAN AV **Property Address:** 

PLAINWELL, MI 49080

Liber/Page: 3030/921 **Created:** 01/21/2020 01/21/2020 Split: Active: Active

**Public Impr.:** None **Topography:** None

**Mailing Address: Description:** 

CITY OF PLAINWELL 211 N MAIN ST PLAINWELL MI 49080

COM E 1/4 COR TH N 57DEG24'47" W 454.61' N 32DEG 35'13" E 33' TH N 31DEG56'55" E 197.93' TH N 07DEG17'57" E 59.74' TH N 17DEG05'45" W 252.05' TH N 03DEG54'01" E 21.45' TO POB TH S 78DEG15'18" W 25.86' TH N 16DEG42'54" W 7.47' TH N 29DEG54′51″ E 28.86′ TH N 49DEG09′09″ E 23.08′ TH N 32DEG27′00″ E 44.5′ TH N 57DEG33′00″ W 45.42′ TH N 02DEG14'00" E 117.13' TH N 29DEG38'27" W 42.46' TH N 60DEG04'50" W 117.22' TH N 70DEG40'22" W 89.63' TH N 58DEG48'47" W 159.21' TH N 52DEG46'09" W 96.23' TH N 62DEG16'25" W 431.45' TH N 79DEG19'15" W 163.64' TH N 39DEG40'12" W 123.84' TH N 30DEG47'50" W 189.5' TH N 46DEG12'55" W 309.8' TH N 41DEG59'06" W 237.83' TH N

54DEG41'10" W 417.54' TH N 31DEG47'50" W 195.55' TH N 32DEG31'30" E 50.89' TO POB 2.64 A. M/L SEC 30 T1N R11W

**Average Depth:** 

0.0

**Current Class:** 

School:

Previous Class: Gov. Unit: MAP #

Neighborhood:

005.New Class - 005 005.New Class - 005 55 PLAINWELL CITY PL 76 (180 MICH)

03010 PLAINWELL SCHOOL

(2020).

SPLIT/COMBINED ON 01/21/2020 FROM 55-030-076-00;

Most Recen None Found	t Sale Infoi	rmation ————				
Most Recen	t Permit In	formation ———				
Physical Pro	operty Char	acteristics ———				
2020 S.E.V.:	0	2020 Taxable:	0	Lot Dimensions:		
2019 S.E.V.:	0	2019 Taxable:	0	Acreage:	0.00	
Zoning:		Land Value:	0	Frontage:	0.0	

**Improvement Data** 

0.000

None

PRE:

Image		

Land Impr. Value:

Parcel: 55-030-076-05 **Owner's Name:** CITY OF PLAINWELL 180 MICHIGAN AV **Property Address:** PLAINWELL, MI 49080

3030/921 **Created:** 01/21/2020 01/21/2020

Active: Active

**Public Impr.:** None Topography: None

**Mailing Address: Description:** 

CITY OF PLAINWELL 211 N MAIN ST PLAINWELL MI 49080

Liber/Page:

Split:

COM E 1/4 COR TH N 57DEG24'47" W 454.61' TH N 32DEG35'13" E 33' TH N 57DEG24'47" W 1439.29' TH N 33DEG20'05" E 367' TO POB TH N 57DEG24'47" W 341.83' TH N 33DEG20'05" E 93.89' TH N 56DEG33'04" W 65.48' TH S 32DEG44'59" W 57.25' TH N 57DEG53'02" W 99' TH N 32DEG44'59" E 105.25' TH N 57DEG11'36" W 279.75' TH N 60DEG41'01" W 50.09' TH S

005.New Class - 005 005.New Class - 005 55 PLAINWELL CITY PL 76 (180 MICH)

03010 PLAINWELL SCHOOL

32DEG44′59″ W 125′ TH N 57DEG25′01″ W 115.63′ TH N 32DEG39′05″ E 75.21′ TH N 57DEG30′24″ W 266.48′ TH N 29DEG15′27″ E 150.4′ TH N 57DEG22′52″ W 185.99′ TH N 32DEG32′08″ E 260.35′ TH S 31DEG47′50″ E 195.55′ TH S 54DEG41'10" E 417.54' TH S 41DEG59'06" E 237.83' TH S 46DEG12'55" E 309.89' TH S 30DEG47'50" E 189.5' TH S

39DEG40'12" E 123.84' TH S 33DEG20'05" W 150.16' TO POB 8.17 A. M/L SEC 30 T1N R11W (2020).

**Current Class:** 

School:

Previous Class: Gov. Unit: MAP #

Neighborhood:

SPLIT/COMBINED ON 01/21/2020 FROM 55-030-076-00;

Most Recen None Found	t Sale Inform	nation ————			-	
None Found	nt Permit Info					
2020 S.E.V.:	0	2020 Taxable:	0	Lot Dimensions:		
2019 S.E.V.:	0	2019 Taxable:	0	Acreage:	0.00	
Zoning:		Land Value:	0	Frontage:	0.0	
PRE:	0.000	Land Impr. Value:	0	Average Depth:	0.0	
Improveme	ent Data —					

None

ımage		
L		_

Parcel: 55-030-076-06

Owner's Name: CITY OF PLAINWELL

Property Address: 180 MICHIGAN AV

PLAINWELL, MI 49080

Liber/Page:3030/921Created:01/21/2020Split:01/21/2020Active:Active:

Public Impr.: None Topography: None

**Improvement Data** 

None

Mailing Address: Description:

CITY OF PLAINWELL 211 N MAIN ST PLAINWELL MI 49080 COM E 1/4 COR TH N 57DEG24'47" W 454.61' TH N 32DEG35'13" E 33' TH N 31DEG56'55" E 197.93' TH N 07DEG17'57" E 59.74' TH N 17DEG05'45" W 252.05' TH N 03DEG54'01" E 21.45' TH S 78DEG15'18" W 25.86' TH N 16DEG42'54" W 7.47' TH N 29DEG54'51" E 28.86' TO POB TH N 59DEG17'05" W 62.8' TH N 32DEG27'00" E 68.51' TH S 57DEG33'00 E 69.4' TH S

**Current Class:** 

Previous Class: Gov. Unit: MAP #

Neighborhood:

School:

005.New Class - 005 005.New Class - 005 55 PLAINWELL CITY PL 76 (180 MICH)

03010 PLAINWELL SCHOOL

 $32 DEG27'00 \ W \ 44.5' \ TH \ S \ 49 DEG09'09'' \ W \ 23.08' \ TO \ POB \ SEC \ 30 \ T1N \ R11W \ (2020).$ 

SPLIT/COMBINED ON 01/21/2020 FROM 55-030-076-00;

Most Recen None Found	t Sale Inforn	nation ————				
Most Recen None Found	t Permit Info	ormation ————				
<b>Physical Pro</b>	operty Chara	cteristics —				
2020 S.E.V.:	0	2020 Taxable:	0	Lot Dimensions:		
2019 S.E.V.:	0	2019 Taxable:	0	Acreage:	0.00	
Zoning:		Land Value:	0	Frontage:	0.0	
PRE:	0.000	Land Impr. Value:	0	Average Depth:	0.0	

Image			



### Tax Year 2019

## Property Description & Mapping Division Local Unit Split Approval form

Date to Local Assessor: \_\_\_\_07/12/19

Local Unit Action:	
APPROVED	DENIED
x Split	Error in Legal Description
Split/Combine	Name Change Only
Combine	
Boundary Line Adjustment	
x Complies with PA 5019	Authorized I good Official Signature 1- 10-2020
	THE THE PROPERTY OF THE PROPER
Proposed split of 55-030-076-00 into separate parcels	Proposed split of 55-030-076-00 into separate parcels with survey and legal descriptions is attached with this
letter of Approval.	
	continue on back if necessary
Please review information at your earliest convenience and return this form completed with attached deed to Allegan County	this form completed with attached deed to Allegan County

Please review information at your earliest convenience and return mapping 3283 122nd Ave. Allegan, MI 49010 Fax 269-673-0312.

## OLD MILL PARCEL

## PARCEL 1:

THENCE SOUTH 02° 14' 00" WEST 117.13 FEET; THENCE NORTH 57° 33' 00" WEST 23.98 FEET; THENCE SOUTH 32° 27' 00" WEST 68.51 FEET; THENCE SOUTH 59° 17' 05" EAST 21.38 FEET; THENCE SOUTH 32° 46' 38" WEST 76.55 FEET; THENCE SOUTH 57° 13' 22" EAST 0.50 FEET; THENCE SOUTH 16° 43" 01" EAST 0.58 FEET; THENCE SOUTH 32° 46' 38" WEST 36.68 FEET; THENCE SOUTH 16° 54' 01" EAST 35.77 FEET; THENCE SOUTH 32° 25' 12" WEST 70.23 FEET; DOCUMENT AT THIS TIME. DESCRIPTION IS TO EXCLUDE ALL OF THE BUILDING THAT IS BEING OCCUPIED BY CITY HALL AND THENCE SOUTH 57° 16' 33" EAST 32.42 FEET; THENCE SOUTH 32° 50' 51" WEST 240.96 FEET TO THE POINT OF BEGINNING. CONTAINING 9.21 ACRES, MORE OR LESS. THE INTENT OF THIS THENCE SOUTH 60° 04' 50" EAST 117.22 FEET; THENCE SOUTH 29° 38' 27" EAST 42.46 TO BE THE EXTERIOR OF SAID BUILDING. NO PARTY WALLS WERE SURVEYED AS PART OF THIS THENCE SOUTH 58° 48' 47" EAST 159.21 FEET; THENCE SOUTH 70° 40' 22" EAST; 89.63 THENCE ON SAID NORTHERLY RIGHT-OF-WAY 692.59 FEET; THENCE NORTH 33° 20' 05" EAST 608.68 FEET; BEGINNING OF THE LAND HEREON DESCRIBED; THENCE CONTINUING NORTH 57° 24' 47" WEST M-89 STATE HIGHWAY; THENCE NORTH 57° FEET; THENCE NORTH 32° 35' 13" EAST 33.00 FEET TO THE NORTHERLY RIGHT-OF-WAY OF SAID 30; THENCE NORTH 57° 24' 47" WEST ON THE CENTERLINE OF M-89 (ALLEGAN STREET) 454.61 THAT PART OF SECTION 30, CITY OF PLAINWELL, TOWN 1 NORTH, RANGE 11 WEST, ALLEGAN COUNTY, MICHIGAN, DESCRIBED AS: COMMENCING AT THE EAST QUARTER CORNER OF SECTION SOUTH 62° 16' 25" EAST 71.89 FEET; THENCE SOUTH 52° 46' 09" EAST 96.23 FEET; 24' 47" WEST 237.82 FEET TO THE POINT OF FEET; FEET;

SUBJECT TO SURVEY.

SUBJECT TO ANY AND ALL EASEMENTS AND RESTRICTIONS OF RECORD, OR OTHERWISE.

SUBJECT TO ANY FACTS THAT MAY BE DISCLOSED IN A FULL AND ACCURATE TITLE SEARCH.

THEREOF TAKEN, USED, OR DEEDED FOR STREET, ROAD, OR HIGHWAY PURPOSES SUBJECT TO THE RIGHTS OF THE PUBLIC AND OF ANY GOVERNMENTAL UNIT IN ANY PART

## OLD MILL PARCEL

### PARCEL 1:

**DOCUMENT AT THIS TIME** TO BE THE EXTERIOR OF SAID BUILDING. NO PARTY WALLS WERE SURVEYED AS PART OF THIS DESCRIPTION IS TO EXCLUDE ALL OF THE BUILDING THAT IS BEING OCCUPIED BY CITY HALL AND THENCE SOUTH 57° 16' 33" EAST 32.42 FEET; THENCE SOUTH 32° 50' 51" WEST 240.96 FEET TO THE POINT OF BEGINNING. CONTAINING 9.21 ACRES, MORE OR LESS. THE INTENT OF THIS THENCE SOUTH 16° 43" 01" EAST 0.58 FEET; THENCE SOUTH 32° 46' 38" WEST 36.68 THENCE SOUTH 60° 04' 50" EAST 117.22 FEET; THENCE SOUTH 29° 38' 27" EAST 42.46 THENCE SOUTH 32°46' 38" WEST 76.55 FEET; THENCE SOUTH 57° 13' 22" EAST 0.50 FEET; THENCE SOUTH 32° 27' 00" WEST 68.51 FEET; THENCE SOUTH 59° 17' 05" EAST 21.38 THENCE SOUTH 58° 48' 47" EAST 159.21 FEET; THENCE SOUTH 70° 40' 22" EAST; 89.63 BEGINNING OF THE LAND HEREON DESCRIBED; THENCE CONTINUING NORTH 57° 24′ 47" WEST M-89 STATE HIGHWAY; THENCE NORTH 57° 24' 47" WEST 237.82 FEET TO THE POINT OF THENCE SOUTH 02° 14' 00" WEST 117.13 FEET; THENCE NORTH 57° 33' 00" WEST 23.98 FEET; THENCE SOUTH 62° 16' 25" EAST 71.89 FEET; THENCE SOUTH 52° 46' 09" EAST 96.23 FEET; ON SAID NORTHERLY RIGHT-OF-WAY 692.59 FEET; THENCE NORTH 33° 20' 05" EAST 608.68 FEET, FEET; THENCE NORTH 32° 35' 13" EAST 33.00 FEET TO THE NORTHERLY RIGHT-OF-WAY OF SAID 30; THENCE NORTH 57° 24' 47" WEST ON THE CENTERLINE OF M-89 (ALLEGAN STREET) 454.61 COUNTY, MICHIGAN, DESCRIBED AS: COMMENCING AT THE EAST QUARTER CORNER OF SECTION THAT PART OF SECTION 30, CITY OF PLAINWELL, TOWN 1 NORTH, RANGE 11 WEST, ALLEGAN SOUTH 16°54' 01" EAST 35.77 FEET; THENCE SOUTH 32° 25' 12" WEST 70.23 FEET; FEET;

SUBJECT TO SURVEY.

SUBJECT TO ANY AND ALL EASEMENTS AND RESTRICTIONS OF RECORD, OR OTHERWISE

SUBJECT TO ANY FACTS THAT MAY BE DISCLOSED IN A FULL AND ACCURATE TITLE SEARCH

THEREOF TAKEN, USED, OR DEEDED FOR STREET, ROAD, OR HIGHWAY PURPOSES SUBJECT TO THE RIGHTS OF THE PUBLIC AND OF ANY GOVERNMENTAL UNIT IN:ANY PART

# VACANT PARCEL EAST OF PUBLIC SAFETY

### PARCEL 2:

367.00 FEET; THENCE SOUTH 57° 24' 47" EAST 508.88 FEET TO THE POINT OF BEGINNING CONTAINING 6.77 ACRES, MORE OR LESS. 163.64 FEET; THENCE SOUTH 33° 20' 05" WEST 150.16 FEET; THENCE SOUTH 33° 20' 05" WEST 608.68 FEET; THENCE NORTH 62° 16' 25" WEST 359.55 FEET; THENCE NORTH 79° 19' 15" WEST POINT OF BEGINNING OF THE LAND HEREON DESCRIBED; THENCE NORTH 33° 20' 05" EAST OF-WAY OF SAID M-89 STATE HIGHWAY; THENCE NORTH 57° 24' 47" WEST 930.41 FEET TO THE HIGHWAY 454.61 FEET; THENCE NORTH 32° 35' 13" EAST 33.00 FEET TO THE NORTHERLY RIGHT-30; THENCE NORTH 57° 24' 47" WEST ON THE CENTERLINE OF M-89 (ALLEGAN STREET) STATE COUNTY, MICHIGAN, DESCRIBED AS: COMMENCING AT THE EAST QUARTER CORNER OF SECTION THAT PART OF SECTION 30, CITY OF PLAINWELL, TOWN 1 NORTH, RANGE 11 WEST, ALLEGAN

SUBJECT TO SURVEY

SUBJECT TO ANY AND ALL EASEMENTS AND RESTRICTIONS OF RECORD, OR OTHERWISE

SUBJECT TO ANY FACTS THAT MAY BE DISCLOSED IN A FULL AND ACCURATE TITLE SEARCH

## PUBLIC SAFETY PARCEL

### PARCEL 3:

341.83 FEET; THENCE SOUTH 33° 20' 05" WEST 367.00 FEET TO THE POINT OF BEGINNING. CONTAINING 2.88 ACRES, MORE OR LESS. 341.83 FEET; THENCE NORTH 33° 20' 05" EAST 367.00 FEET; THENCE SOUTH 57° 24' 47" EAST POINT OF BEGINNING OF THE LAND HEREON DESCRIBED; THENCE NORTH 57° 24' 47" WEST OF-WAY OF SAID M-89 STATE HIGHWAY; THENCE NORTH 57° 24' 47" WEST 1439.29 FEET TO THE HIGHWAY 454.61 FEET; THENCE NORTH 32° 35' 13" EAST 33.00 FEET TO THE NORTHERLY RIGHT-30; THENCE NORTH 57° 24' 47" WEST ON THE CENTERLINE OF M-89 (ALLEGAN STREET) STATE COUNTY, MICHIGAN, DESCRIBED AS: COMMENCING AT THE EAST QUARTER CORNER OF SECTION THAT PART OF SECTION 30, CITY OF PLAINWELL, TOWN 1 NORTH, RANGE 11 WEST, ALLEGAN

SUBJECT TO SURVEY.

SUBJECT TO ANY AND ALL EASEMENTS AND RESTRICTIONS OF RECORD, OR OTHERWISE

SUBJECT TO ANY FACTS THAT MAY BE DISCLOSED IN A FULL AND ACCURATE TITLE SEARCH

## RIVERFRONT PARCEL

### PARCEL 4:

THENCE NORTH 32° 31' 30" EAST 50.89 FEET TO THE POINT OF BEGINNING. CONTAINING 2.64 THENCE NORTH 54° 41' 10" WEST 417.54 FEET; THENCE NORTH 31° 47' 50" WEST 195.55 FEET; THENCE NORTH 46° 12' 55" WEST 309.89 FEET; THENCE NORTH 41° 59' 06" WEST 237.83 FEET; THENCE NORTH 39° 40' 12" WEST 123.84 FEET; THENCE NORTH 30° 47' 50" WEST 189.50 FEET; THENCE NORTH 62° 16' 25" WEST 431.45 FEET; THENCE NORTH 79° 19' 15" WEST 163.64 FEET; THENCE NORTH 58° 48' 47" WEST 159.21 FEET; THENCE NORTH 52° 46' 09" WEST 96.23 FEET; THENCE NORTH 60° 04' 50" WEST 117.22 FEET; THENCE NORTH 70° 40' 22" WEST 89.63 FEET; ACRES, MORE OR LESS. THENCE NORTH 02° 14' 00" EAST 117.13 FEET; THENCE NORTH 29° 38' 27" WEST 42.46 FEET; THENCE NORTH 32° 27' 00" EAST 44.50 FEET; THENCE NORTH 57° 33' 00" WEST 45.42 FEET; FEET: THENCE NORTH 29° 54' 51" EAST 28.86 FEET; THENCE NORTH 49° 09' 09" EAST 23.08 FEET; DESCRIBED; THENCE SOUTH 78° 15' 18" WEST 25.86 FEET; THENCE NORTH 16° 42' 54" WEST 7.47 NORTH 07° 17' 57" EAST 59.74 FEET; THENCE NORTH 17° 05' 45" WEST 252.05 FEET; THENCE NORTH 03° 54' 01" EAST 21.45 FEET TO THE POINT OF BEGINNING OF THE LAND HEREON OF-WAY OF SAID M-89 STATE HIGHWAY; THENCE NORTH 31° 56' 55" EAST 197.93 FEET; THENCE HIGHWAY 454.61 FEET; THENCE NORTH 32° 35' 13" EAST 33.00 FEET TO THE NORTHERLY RIGHT-30; THENCE NORTH 57° 24' 47" WEST ON THE CENTERLINE OF M-89 (ALLEGAN STREET) STATE COUNTY, MICHIGAN DESCRIBED AS: COMMENCING AT THE EAST QUARTER CORNER OF SECTION THAT PART OF SECTION 30, CITY OF PLAINWELL, TOWN 1 NORTH, RANGE 11 WEST, ALLEGAN

SUBJECT TO SURVEY.

SUBJECT TO ANY AND ALL EASEMENTS AND RESTRICTIONS OF RECORD, OR OTHERWISE

SUBJECT TO ANY FACTS THAT MAY BE DISCLOSED IN A FULL AND ACCURATE TITLE SEARCH

## STREET PARCEL 5: VACANT PARCEL NORTH OF PUBLIC SAFETY AND PRINCE

SOUTH 41° 59′ 06" EAST 237.83 FEET; THENCE SOUTH 46°12′ 55" EAST 309.89 FEET; THENCE SOUTH 33° 20' 05" WEST 150.16 FEET TO THE POINT OF BEGINNING. CONTAINING 8.17 ACRES, SOUTH 30° 47′ 50″ EAST 189.50 FEET; THENCE SOUTH 39° 40′ 12″ EAST 123.84 FEET; THENCE THENCE SOUTH 31° 47′ 50" EAST 195.55 FEET; THENCE SOUTH 54° 41′ 10" EAST 417.54 FEET; THENCE NORTH 57° 22′ 52" WEST 185.99 FEET; THENCE NORTH 32° 32′ 08" EAST 260.35 FEET; THENCE NORTH 57° 30' 24" WEST 266.48 FEET; THENCE NORTH 29° 15' 27" EAST 150.40 FEET; THENCE NORTH 57° 25′ 01″ WEST 115.63 FEET; THENCE NORTH 32° 39′ 05″ EAST 75.21 FEET; MORE OR LESS THENCE NORTH 60° 41′ 01″ WEST 50.09 FEET; THENCE SOUTH 32° 44′ 59″ WEST 125.00 FEET; THENCE NORTH 32° 44′ 59″ EAST 105.25 FEET; THENCE NORTH 57° 11′ 36″ WEST 279.75 FEET; RIGHT-OF-WAY LINE 1439.29 FEET; THENCE NORTH 33° 20' 05" EAST 367.00 FEET TO THE POINT HIGHWAY 454.61 FEET; THENCE NORTH 32° 35′ 13" EAST 33.00 FEET TO THE NORTHERLY RIGHT-THENCE SOUTH 32° 44′ 59″ WEST 57.25 FEET; THENCE NORTH 57° 53′ 02″ WEST 99.00 FEET; THENCE NORTH 33° 20 ' 05" EAST 93.89 FEET; THENCE NORTH 56° 33′ 04" WEST 65.48 FEET; OF BEGINNING OF THE LAND HEREON DESCRIBED; THENCE NORTH 57° 24' 47" WEST 341.83 FEET; OF-WAY OF SAID M-89 STATE HIGHWAY; THENCE NORTH 57° 24' 47" WEST ON SAID NORTHERLY 30; THENCE NORTH 57° 24' 47" WEST ON THE CENTERLINE OF M-89 (ALLEGAN STREET) STATE COUNTY, MICHIGAN DESCRIBED AS: COMMENCING AT THE EAST QUARTER CORNER OF SECTION THAT PART OF SECTION 30, CITY OF PLAINWELL, TOWN 1 NORTH, RANGE 11 WEST, ALLEGAN

SUBJECT TO SURVEY.

SUBJECT TO ANY AND ALL EASEMENTS AND RESTRICTIONS OF RECORD, OR OTHERWISE

SUBJECT TO ANY FACTS THAT MAY BE DISCLOSED IN A FULL AND ACCURATE TITLE SEARCH

## CITY HALL PARCEL

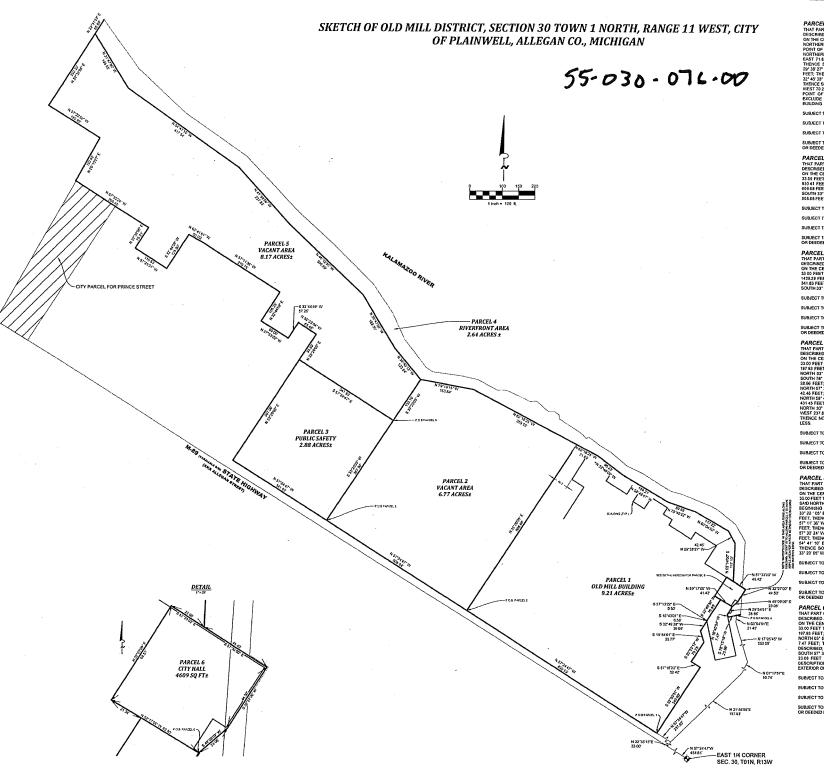
### PARCEL 6:

THIS DOCUMENT AT THIS TIME AND TO BE THE EXTERIOR OF SAID BUILDING. NO PARTY WALLS WERE SURVEYED AS PART OF DESCRIPTION IS TO ENCOMPASS ALL OF THE BUILDING THAT IS BEING OCCUPIED BY CITY HALL THE POINT OF BEGINNING. CONTAINING 4609 SQ.FT., MORE OR LESS. THE INTENT OF THIS THENCE SOUTH 32° 27' 00" WEST 44.50 FEET; THENCE SOUTH 49° 09' 09" WEST 23.08 FEET TO THENCE NORTH 32°27' 00" EAST 68.51 FEET; THENCE SOUTH 57°33' 00" EAST 69.40 FEET; OF BEGINNING OF THE LAND HEREON DESCRIBED; THENCE NORTH 59° 17' 05" WEST 62.80 FEET; NORTH 16° 42' 54" WEST 7.47 FEET; THENCE NORTH 29° 54' 51" EAST 28.86 FEET TO THE POINT NORTH 03° 54' 01" EAST 21.45 FEET; THENCE SOUTH 78° 15' 18" WEST 25.86 FEET; THENCE NORTH 07° 17' 57" EAST 59.74 FEET; THENCE NORTH 17° 05' 45" WEST 252.05 FEET; THENCE OF-WAY OF SAID M-89 STATE HIGHWAY; THENCE NORTH 31° 56' 55" EAST 197.93 FEET; THENCE HIGHWAY 454.61 FEET; THENCE NORTH 32° 35' 13" EAST 33.00 FEET TO THE NORTHERLY RIGHT-30; THENCE NORTH 57° 24' 47" WEST ON THE CENTERLINE OF M-89 (ALLEGAN STREET) STATE COUNTY, MICHIGAN, DESCRIBED AS: COMMENCING AT THE EAST QUARTER CORNER OF SECTION THAT PART OF SECTION 30, CITY OF PLAINWELL, TOWN 1 NORTH, RANGE 11 WEST, ALLEGAN

SUBJECT TO SURVEY

SUBJECT TO ANY AND ALL EASEMENTS AND RESTRICTIONS OF RECORD, OR OTHERWISE

SUBJECT TO ANY FACTS THAT MAY BE DISCLOSED IN A FULL AND ACCURATE TITLE SEARCH



PARCEL 1:

THAT FART OF SECTION 33, CITY OF PLANMELL TOWN I NORTH PANGE 11 WEST ALLEGAY COMMY, INCURDAN
DESCRIBED AS COMMERCING AT THE EAST CHARTER CORNER OF SECTION 33, THENCE NORTH 57: 24: 47" WEST
ON THE CENTERING OF HAS PALLEGAY STREET 144: 61 FEET, THENCE NORTH 32" 35: 17" EAST 30.0 FEET TO THE
OWNTHERN'S KONT-OF-WAY OF SAME AND \$5 STATE NORTH, THENCE NORTH 32" 35: 17" EAST 30.0 FEET TO THE
OWNTHERN'S ROUTH-OF-WAY OF SAME AND \$5 STATE NORTH, THENCE NORTH 32" 32" 12" AT WEST 32" FEET TO THE
NORTHERN'S ROUTH-OF-WAY 90.0 FEET, THENCE NORTH 33" 30" OF EAST 600.01 EST 600.01 EST 600.01 EST 600.01

NORTHERN'S ROUTH-OF-WAY 90.00 FEET, THENCE NORTH 33" 30" OF EAST 600.01 EST 65.00

NORTHERN'S ROUTH-OF-WAY 90.00 FEET, THENCE NORTH 33" 30" OF EAST 600.01 EST 600.01 EST 132.01

FEET, THENCE SOUTH 32" 6" OF EAST 60.01 FEET, THENCE SOUTH 50" AT EAST 132.01

FEET, THENCE SOUTH 32" 25" OF WEST 50.01 EST 61.00

FEET, THENCE SOUTH 32" 25" OF WEST 50.01 EST 61.00

FEET, THENCE SOUTH 32" 25" OF WEST 50.01 EST. THENCE SOUTH 50" AT EAST 61.00

FEET, THENCE SOUTH 32" 25" OF WEST 50.01 EST. THENCE SOUTH 32" AT WEST 70.00

FEET, THENCE SOUTH 32" 25" OF WEST 60.01 EST. THENCE SOUTH 35" AT WEST 70.00

FEET, THENCE SOUTH 32" 25" OF WEST 60.01 EST. THENCE SOUTH 35" AT WEST 70.00

FEET, THENCE SOUTH 32" 25" OF WEST 60.01 EST. THENCE SOUTH 35" AT WEST 70.00

FEET, THENCE SOUTH 32" 25" OF WEST 60.01 EST. THENCE SOUTH 35" AT WEST 70.00

FEET TO THE CONTROL OF THE SOUTH 35" AT WEST 70.00

FEET TO THE CONTROL OF THE SOUTH 35" AT WEST 70.00

FEET TO THE CONTROL OF THE SOUTH 35" AT WEST 70.00

FEET TO THE SOUTH 70" AT WEST 70.00

FEET THENCE SOUTH 70" AT WEST 70.00

FEET THENCE

### SUBJECT TO SURVEY

SUBJECT TO ANY AND ALL EASEMENTS AND RESTRICTIONS OF RECORD, OR OTHERWISE.

SUBJECT TO JAY FACTS THAT MAY BE DISCLOSED IN A FULL AND ACCURATE TITLE SEARCH

SUBJECT TO THE RIGHTS OF THE PUBLIC AND OF JAY GOVERNMENTAL UNIT IN ANY PART THEREOF TAKEN, USED OR DEEDED FOR STREET, ROAD, OR HIGHWAY PURPOSES

PARCEL 2:

THAT PART OF SECTION 10, CITY OF FLANMELL, TOWN 1 INORTH, RANGE 11 WEST, ALLEGAN COUNTY, MICHOUN DESCRIBED AS COMMERCING AT THE EAST CHAFTER CORNER OF SECTION 10. THENCE WORTH 57' 12" of 1" WEST ON THE CENTERARY OF 149 ALLEGAN STREET) STATE INORTHY 451 IF FEET, THENCE WORTH 32" 15" 13" EAST 13.0 FEET TO THE KOKTHERKY DOWN-TO-AVEN OF 500 MAS 91 STATE INDRIVING THENCE KOKTH 32" 15" 12" EAST 13.0 FEET TO THE KOKTHERKY DOWN-TO-AVEN OF 500 MAS 91 STATE INDRIVING. THENCE KOKTH 32" 26" EAST 1854 EET. THE PROPERTY OF ECONOMIC OF THE LAND HERCON DESCRIBET, THENCE KOKTH 32" 26" EAST 1854 EET. THENCE SOUTH 32" 26" EAST 1854 EET. THENCE SOUTH 32" 26" EAST 1854 EET. THENCE SOUTH 35" 12" OF WEST 1951 EETET. THENCE SOUTH 58" 14" OF WEST 1951 EETET.

SUBJECT TO ANY AND ALL EASEMENTS AND RESTRICTIONS OF RECORD, OR OTHERWISE

SUBJECT TO ANY FACTS THAT MAY BE DISCLOSED IN A FULL AND ACCURATE TITLE SEARCH.

SUBJECT TO THE RIGHTS OF THE PUBLIC AND OF ANY GOVERNMENTAL UNIT IN ANY PART THEREOF TAKEN, USED, OR DEEDED FOR STREET, ROAD, OR HIGHWAY PURPOSES

PARCEL 3?

THAT PART OF SECTION 30, CITY OF PLANMELL, TOWN I NORTH, RANGE 11 WEST, ALEGAN COUNTY, MICHIGAN,
DESCREED AS COMMERCING AT THE EAST QUARTER CORNER OF SECTION 30, TRENCE RORTH 57 24 of YEST
ON THE CENTERINE OF LIANS PALLED AS TRENCE THAT RORMAY 454 15 EST, TRENCE RORTH 32 35 IT EAST
30.01 FEET TO THE RORTHERITY RIGHT-OF-WAY OF SUD MAIN STATE MIGHINAY, THENCE RORTH 57 24 of YEST
WAS REET AS THE RORTHERITY RIGHT-OF-WAY OF SUD MAIN STATE MIGHINAY, THENCE RORTH 57 24 of YEST.

### SUBJECT TO SURVEY.

SUBJECT TO ANY AND ALL EASEMENTS AND RESTRICTIONS OF RECORD, OR OTHERMSE.

SUBJECT TO ANY FACTS THAT WAY BE DISCLOSED IN A FULL AND ACCURATE TITLE SEARCH

SUBJECT TO THE RIGHTS OF THE PUBLIC AND OF ANY GOVERNMENTAL UNIT IN ANY PART THEREOF TAKEN, USED OR DEEDED FOR STREET, ROAD, OR HIGHWAY PURPOSES

OR DEBUSTOR STREET, RAWL OR REMANDED YOUR LOOK TO BE ALL TOWN I MORTH, RAKKE 11 WEST, ALLEGAR COMITY, MICHIGAN PARCEL ST.

THAT RAFT OF SECTION 30, CITY OF PLANMELL TOWN I MORTH, RAKKE 11 WEST, ALLEGAR COMITY, MICHIGAN BESCROBED AN COMMENCIAL AT THE EAST COLAREST CORRECT OF SECTION 30, TERMOE MORTH 57' 22' 47' WEST OF THE COLOREST CORRECT OF THE MORTHAY MASS OF THE MORTHAY MASS OF THE TOWN IT SECTION 30' TO SET OF THE MORTHAY MASS OF THE MORTHAY MASS OF THE MORTHAY MASS OF THE MORTHAY OF THE MORT

SUBJECT TO ANY AND ALL EASEMENTS AND RESTRICTIONS OF RECORD, OR OTHERWISI

SUBJECT TO ANY FACTS THAT MAY BE DISCLOSED IN A FULL AND ACCURATE TITLE SEARCH.

PARCEL 5:

THAT PART OF SECTION 30, CITY OF PLANMELL TOWN 1 NORTH, NAME 11 WEST, ALLEGAN COUNTY, INCIDION DESCRIBED AS COMMENDERS AT THE EAST QUARTER CONNERS OF SECTION 30. THEMSE NORTH 37' 24' AT WEST ON THE CONTRIGUENCE OF MAY QUARTER CONNERS OF SECTION 30. THEMSE NORTH 37' 34' DIVESTION OF THE CONTRIGUENCE OF MAY QUARTER OF THEMSE NORTH 32' 35' ID SECTION 313.00 THE TO THE MORTHMENT REGIFTOR-WAY OF SAID MAY STATE HEIGHTOWN, THEMSE NORTH 32' 34' ID SECTION 313.00 THE TO THE MORTHMENT REGIFTOR-WAS AND ASSESSMENT OF THE MORTHMENT AND ASSESSMENT AS A SECTION 32' AS IT WEST OF SECTION 32' AND ASSESSMENT AS A SECTION 32' AS IT WEST OF SAID ASSESSMENT AS A SECTION 32' AS IT WEST AS A SECTION 32' AS A SECTION

SUBJECT TO ANY AND ALL EASEMENTS AND RESTRICTIONS OF RECORD, OR OTHERWISE

SUBJECT TO ANY FACTS THAT MAY BE DISCLOSED IN A FULL AND ACCURATE TITLE SEARCH

SUBJECT TO THE RIGHTS OF THE PUBLIC AND OF JANY GOVERNMENTAL UNIT IN JANY PART THEREOF TAXEN, USED OR DEEDED FOR STREET, ROAD, OR HIGHWAY PURPOSES

PARCEL 6:

THAT PART OF SECTION 30, CITY OF PLANMELL TOWN I NORTH, RANGE 11 WEST, ALEGAN COUNTY, MICHIGAN DESCREED AS COMMENDIA OF THE EAST QUARTER CORNER OF SECTION 30, THENCE WORTH 15" 22" 4" WEST ON THE COLTRESSOR OF THE PARCE WORTH 15" 25" 1" WEST AND THE COLTRESSOR OF THE PARCE WORTH 12" 35" 1" WEST AND THE COLTRESSOR OF THE THENCE WORTH 12" 15" 1" SET AT SECTION OF THE PARCE WORTH 13" 15" 15" EAST 25" AT SECTION OF THE PARCE WORTH 13" 15" 15" AST 25" AT SECTION OF THE PARCE WORTH 13" 15" AST 25" AT SECTION OF THE THENCE WORTH 15" 15" WEST 25" AST 25" THENCE WORTH 15" 15" AST 25" AST 25

SUBJECT TO ANY AND ALL EASEMENTS AND RESTRICTIONS OF RECORD, OR OTHERWISE

SUBJECT TO ANY FACTS THAT MAY BE DISCLOSED IN A FULL AND ACCURATE TITLE SEARCH

SUBJECT TO THE RIGHTS OF THE PUBLIC AND OF ANY GOVERNMENTAL UNIT IN ANY PART THEREOF TAXEN, USED, OR DEEDED FOR STREET, ROAD, OR HIGHWAY FURPOSES



BENTON HARRON

KALAWAZOO

ALLEGAN

ROYAL OAK 248 791.1371

nava governéhonan com



LD MILL DISTRIC

CITY OF PLAINWELL

REVISIONS

1 OF 1

### **Water Renewal**

Superintendent: Bryan Pond

April 2020



### **Significant Department Actions and Results**

We worked only necessary hours to maintain plant operations to remain in compliance with our NPDES permit. Due to the COVID virus.

The plant "City" NPDES discharge permit application was submitted to EGLE as part of my duties, the permit is good for five years and regulates our discharge limits to the Kalamazoo River.

### **Pending Items (including CIP)**

### **Expenditure Summary/Issues**

Sherwood street sewer improvements

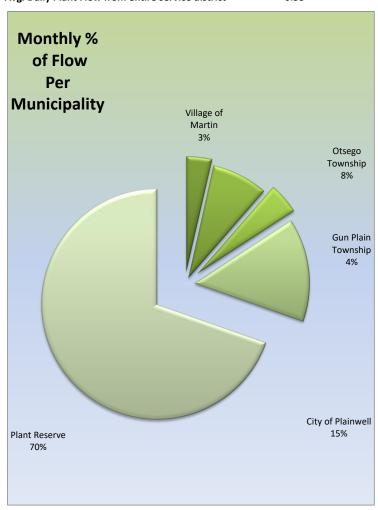
(budgeted) (completed) \$277,259 yes

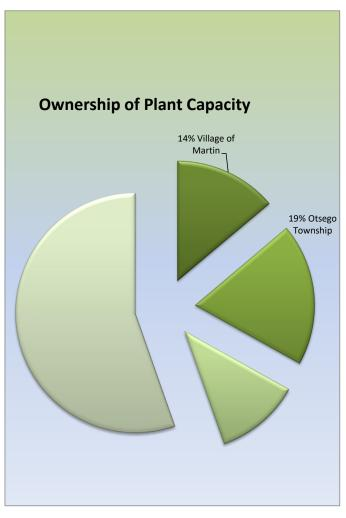
### Monthly Flow Data

Our permitted volume of treatment is 1,300,000 gallons per day. The table and graph below shows the breakdown of average monthly flow from our customer communities, the percent ownership of our customer communities.

Permitted Daily Flow

		Daily 1 low		
	Total Gallons	Gallons	Reserve	Ownership of Plant Capacity
Village of Martin	951,113			
Gun River MH Park	418,000			
US 131 Motor Sports Park	0			
Total:	1,369,113			
AVG. DAILY:	39,118	180,000	78%	14%
Otsego Township Total:	3,082,455			
AVG. DAILY:	88,070	250,000	65%	19%
Gun Plain Township Total:	1,409,000			
North Point Church	0			
North 10th Street	307,330			
Gores Addition	1,000			
AVG. DAILY	49,067	150,000	67%	12%
·				
City of Plainwell Total:	5675569			
AVG. DAILY:	189185.62	720,000	74%	55%
Avg. Daily Plant Flow from entire service district	0.38			





### State Required Reporting Compatible Pollutants

	MI State Requirement	City Benchmark	Monthly Avg. Reported/MDEQ
--	-------------------------	----------------	-------------------------------

### Carbonaceous Biochemical oxygen demand (CBOD-5):

25 mg/l 15 12.32

This test measures the amount of oxygen consumed by bacteria during the decomposition of organic materials. Organic materials from wastewater treatment facility act as a food source for bacteria.

### TOTAL SUSPENDED SOLIDS (TSS): 30 mg/l 15 13

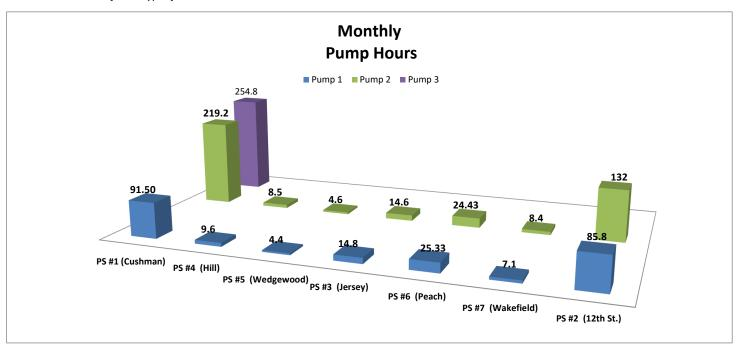
Includes all particles suspended in water which will not pass through a filter. As levels of TSS increase, a water body begins to lose its ability to support a diversity of aquatic life.

PHOSPHORUS (P): 1.0 mg/l 0.45 0.40

Controlling phosphorous discharges is a key factor in preventing eutrophication of surface waters. Eutrophication is caused by water enrichment of inorganic plant nutrients. Eutrophication negatively effects water bodies due to increases in algal blooming, causing excessive plant growth which depletes dissolved oxygen in the river which is necessary for aquatic life to survive.

 Total Coliform (COLI):
 200counts/ml
 50
 1

A group of bacteria found in soil, on vegetation and in large numbers in the intestine of warm-blooded animals, including humans. Water is not a natural medium for coliform organisms and their presence in water is indicative of some type of contamination.



Pumps convey the waste where gravity sewers cannot, run times are a indicator of how the station is operating and being maintained.

05/21/2020

### INVOICE APPROVAL BY INVOICE REPORT FOR CITY OF PLAINWELL

EXP CHECK RUN DATES 05/26/2020 - 05/26/2020

### JOURNALIZED OPEN AND PAID

BANK CODE: UBAP - CHECK TYPE: PAPER CHECK

Vendor Code	Vendor Name Invoice	Description	Amount
000002 TOTAL FOR: AT&T	AT&T - SBC MAY-20 - SBC	PHONES THROUGH 06/12/2020	1,034.86 1,034.86
000009	CONSUMERS ENERGY		
	9318267761	LAND LEASE ACORN STREET	100.00
TOTAL FOR: CONS	UMERS ENERGY		100.00
	_		
000010	RIDDERMAN & SONS OI		
	132963	DPW DIESEL FUEL 05/11/2020	379.50
	132997	DPW GAS 05/11/2020	374.20
TOTAL 500 DIDD!	30730	GASOLINE @ AIRPORT 5/07/2020	53.80
TOTAL FOR: RIDDE	ERMAN & SONS OIL CO INC	;	807.50
000034	VEDIZON		
000034	VERIZON	LITHETY AAA CHUNE CELL CERVICE OA IAA ISO OE IAO ISO	44.52
TOTAL FOR VERIS		UTILITY MACHINE CELL SERVICE 04/11/20 - 05/10/20	44.52
TOTAL FOR: VERIZ	ON		44.52
000035	ADDITED IMACINIC		
000035	APPLIED IMAGING	CITY HALL CODIED CHARCES TO DE /12/2020	214 20
	1540604	CITY HALL COPIER CHARGES TO 05/12/2020	214.30
TOTAL FOR ARRIV	1540635	DPW/WR COPIER CHARGES TO 05/15/2020	14.74
TOTAL FOR: APPLI	IED IIVIAGING		229.04
000095	ONE WAY PRODUCTS IN		
000093	727950.1	DPS - TOWELS & BATH TISSUE	152.20
TOTAL EOD: ONE V	WAY PRODUCTS INC	DP3 - TOWELS & BATH HISSUE	152.20
TOTAL FOR. ONE	WAT PRODUCTS INC		132.20
000104	HARDINGS MARKET 380		
000104	2020.05	FLOWER BEDS	20.00
	2020.05A	MULCH - FLOWER BED IN FRONT OF PERCEPTIVE CONTR	3.99
TOTAL FOR: HARD	DINGS MARKET 380	Wolch Teower bed in thom of tercel five count	23.99
1017121011111111			
000134	HAROLD ZIEGLER FORD		
	300367	CAR #5 REPLACED HOUSING/BRACKET FOR ENGINE & CO	967.40
TOTAL FOR: HARC	OLD ZIEGLER FORD		967.40
000140	HACH CO		
		WATER TESTING SUPPLIES	951.36
TOTAL FOR: HACH			951.36
000157	DAVID RANTZ		
	2020.05	DUTY & TAX ON COVID-19 THERMOMETER - DPS	20.50
TOTAL FOR: DAVID	D RANTZ	<del></del> -	20.50

000164	ETNA SUPPLY CO INC		
	S103507545.001	WATER PARTS , METERS & PAINT	524.76
TOTAL FOR: ETNA S	SUPPLY CO INC		524.76
000282	OUDBIER INSTRUMENT (	COINC	
000282	9469	REPLACED OXYGEN SENSOR, WIRED KURTZ THERMO FLC	691.30
TOTAL FOR: OUDBI	ER INSTRUMENT CO INC		691.30
000682	MAIN-TECH SERVICES IN		
TOTAL FOR MAIN	100507	12TH ST LIFT STATION MAINTENANCE 4/21/2020	299.00
TOTAL FOR: MAIN-	TECH SERVICES INC		299.00
000714	WEBB CHEMICAL SERVIC	CE CORP	
	506361	WR - FERRIC CHLORIDE SOLUTION	4,141.00
TOTAL FOR: WEBB	CHEMICAL SERVICE CORP		4,141.00
000984	EVOQUA WATER TECHN	•	
TOTAL FOR EVOCA	904441619 JA WATER TECHNOLOGIES	APRIL 2020 ODOR CONTROL	300.00
TOTAL FOR. EVOQ	DA WATER TECHNOLOGIES	LLC (SIEW	300.00
001019	KENT CNTY HEALTH DEP	T **	
	EH043020-6104	WATER TESTING APRIL 2020	16.00
	EH043020-934284	WATER TESTING APRIL 2020	96.00
TOTAL FOR: KENT (	NTY HEALTH DEPT **		112.00
001043	BS&A SOFTWARE	WORK ORDERS SOFTWARE	1 000 00
TOTAL FOR: BS&A		WORK ORDERS SOFTWARE	1,990.00 1,990.00
TOTAL TON. BOXA	JOI I WAILE		1,330.00
001413	NORTH CENTRAL NCL OF	- WISCONSIN INC	
	439000	WR LAB SUPPLIES	963.23
TOTAL FOR: NORTH	CENTRAL NCL OF WISCON	NSIN INC	963.23
004000	DED CERTILIE CONTROLS		
001829	PERCEPTIVE CONTROLS I 14397	SCADA BATTERY BACKUP/SUPPORT	400.00
TOTAL FOR: PERCE	PTIVE CONTROLS INC	·	490.00 490.00
10171210111121102			
002219	CLARK TECHNICAL SERVI	CES	
	498	MAIL SERVER CONFIGURATION & INSTALL	5,060.00
	498A	APRIL 2020 CITY WIDE IT SERVICES	1,392.49
TOTAL FOR: CLARK	TECHNICAL SERVICES		6,452.49
002286	MICHIGAN ELECTION RE	SOURCESTIC	
002280	12021	QVF AV APP, ENVELOPE & BALLOT INSTRUCTIONS	381.58
	12036	QVF DUAL AV APPLICATION	82.07
TOTAL FOR: MICHI	GAN ELECTION RESOURCES		463.65
002301	JOYFUL CLEANING - LIND		
TOTAL FOR LOVE	1142	APRIL 2020 CLEANING SERVICES	964.00
TOTAL FOR: JOYFU	L CLEANING - LINDA TUBBS	) 	964.00
002323	BELLE TIRE		
<del>-</del>	<u>-</u>		

	35008010	SEASONAL CHANGE OVER CAR #4	58.00
TOTAL FOR: BELLE	35013425 TIRE	SET OF TIRES (4) - CAR #1	874.00 932.00
TOTAL TON: BLLLL			332.00
002325	SEVERANCE ELECTRIC CO	O INC	
TOTAL FOR: CEVER	10049	TRAFFIC SIGNAL REPLACEMENT - HIGH SCHOOL/STARR R	
TOTAL FOR: SEVER	ANCE ELECTRIC CO INC		69.00
002402	STEENSMA LAWN & PO	WER EQUIPMENT	
	702343	CHAINSAW CHAIN	34.11
TOTAL 500 STEEL	703735	OIL - MOWER #23	57.80
TOTAL FOR: STEEN	SMA LAWN & POWER EQL	JIPMENT	91.91
002423	ANALYTICAL TESTING &	CONSULT, INC	
	5130-20	ASBESTOS SURVEY/TESTING - MILL SITE	1,120.00
TOTAL FOR: ANALY	TICAL TESTING & CONSUL	T, INC	1,120.00
002479	ENCINEEDED DOOTECTION	DNI CVCTEME INIC	
002478	ENGINEERED PROTECTION A778818	FIRE SYSTEM MONITORING/TESTING 6/01/20 - 8/31/20	190.02
TOTAL FOR: ENGIN	EERED PROTECTION SYSTE		190.02
002562	CITY OF ALLEGAN		
TOTAL FOR: CITY O	0000008574	WATER TESTING JAN-MAR 2020	378.00 378.00
TOTAL FOR. CITT O	FALLEGAN		376.00
002582	PLAINWELL REDI MIX - C	COSGROVE ENTER	
	10179	3 YDS LIME - E CHART ST/WOODHAMS	366.00
TOTAL FOR: PLAIN	WELL REDI MIX - COSGRO\	/E ENTER	366.00
002650	FUEL MANAGEMENT SY	STEM/PACIFIC PRID	
002030	87490	POLICE/FIRE FUEL 05/01/20 - 05/15/20	346.88
TOTAL FOR: FUEL N	MANAGEMENT SYSTEM/PA		346.88
002703	CONTINENTAL LINEN SE		44.26
	2020.04DPS 2020.04DPW	APRIL 2020 DPS RUGS  APRIL 2020 DPW UNIFORM/RUGS/MISC	44.36 180.94
	2020.04WR	APRIL 2020 WR UNIFORMS/RUGS	66.38
TOTAL FOR: CONTI	NENTAL LINEN SERVICES II	NC	291.68
002708	MORGAN BIRGE' & ASSO 55862	DCIATES  MAY 2020 PHONE MAINTENANCE	120.00
TOTAL FOR: MORG	SAN BIRGE' & ASSOCIATES		130.00 130.00
	7.11 2.11.02 (2.7.0300), 1123		130.00
002813	GORDON WATER SYSTEI	MS	
	1876723	COOLER RENTAL - CH	8.00
TOTAL FOR: GORDO	ON WATER SYSTEMS		8.00
003067	HELPNET (BBC-HELPNET	)	
	29683	EAP APRIL - JUNE 2020	299.88
TOTAL FOR: HELPN	ET (BBC-HELPNET)		299.88
004465			
004190	WATERSOLVE LLC		

	8534	WR - SOLVE 137, 1 DRUM	975.00		
TOTAL FOR: WATE	RSOLVE LLC		975.00		
004220	US BANK EQUIPMENT F		440.00		
	414246926	JUNE 2020 DPW/WR COPIER	113.00		
TOTAL FOR: US BA	NK EQUIPMENT FINANCE (	(COPIER)	113.00		
004765	WOODHAMS EQUIPME		2.522.22		
TOTAL FOR 14/00/	7969	PICK-UP SWEEPER FOR SKID STEER	2,500.00		
TOTAL FOR: WOOL	DHAMS EQUIPMENT INC		2,500.00		
004003	ADDOM/ ENERGY INC				
004803	ARROW ENERGY INC	ALDDODT FLIEL F /4.0/2020	2 020 07		
TOTAL FOR ARROY	127059	AIRPORT FUEL 5/19/2020	3,029.07		
TOTAL FOR: ARRO	W ENERGY INC		3,029.07		
004913					
004812	FISH WINDOW CLEANIN 2647-83202	DPS - EXTERIOR WINDOW CLEANING	150.00		
TOTAL FOR FIGURE		DPS - EXTERIOR WINDOW CLEANING			
TOTAL FOR: FISH V	VINDOW CLEANING		150.00		
004837	MUNICIPAL WEB SERVIO	rec			
004657	53791	APRIL 2020 WEBSITE CMS HOSTING	200.00		
TOTAL FOR MUNI	CIPAL WEB SERVICES	APRIL 2020 WEBSITE CIVIS HOSTING	200.00		
TOTAL FOR. IVIOINI	CIPAL WED SERVICES		200.00		
004855	PLAINWELL ACE HARDW	/ADE			
004633	5157	FLOWER PROGRAM	4.58		
	5162	PAINT FOR MISS DIGS	13.18		
	5174	GAS CAN	44.99		
	5174	FLOWER PROGRAM	17.99		
	5176	GRASS SEED - 563 W BRIDGE ST	23.99		
	5178	HICKS PARK - REPLACED BUSHES	32.77		
	5178	FLAG ROPE	13.99		
	5189	PARTS FOR CITY CLOCK	18.08		
	5199	AIRPORT	4.99		
	5201	GARDEN SPRAYER FOR SHOP	14.99		
		HYDRANT PAINTING			
	5202		16.10		
	5203 5220	PAINT, HYDRANTS PELL PARK/ CITY HALL FLAG	67.98 11.18		
	5221	PELL PARK/CITY HALL FLAG  PELL PARK/CITY HALL FLAG	13.99		
	5224	WELCOME SIGN, ALLEGAN ST	35.33		
	5225	SAW PARTS	16.98		
	5229	WELCOME SIGN, ALLEGAN ST	15.47		
	5240	SUPPLIES FOR COVID-19 DIVIDER	11.98		
	5240	BRASS NOZZLE - FIRE STATION	15.98		
	5242	IRRIGATION - SHERWOOD	25.26		
	5246	CAUTION TAPE - SHOP	9.99		
	5253	LED PATTERN SHOPLIGHT FOR SHOP	49.99		
	5259	COVID-19 DIVIDER FOR CITY HALL	6.59		
	5262	BATTERIES, EAR PROTECTION	49.17		
	5264	IRRIGATION PARTS/SUPPLIES	22.72		
	5265	HOOKS FOR HANGING BASKETS	13.14		
	5269	WATERING WAND	23.95		
	5270	IRRIGATION PARTS/SUPPLIES	54.59		
	J210	IMMOATION I AMB/3011 LIES	34.33		

	5288	MULCH - FLOWER BED IN FRONT OF PERCEPTIVE	59.88
	5290	MULCH - FLOWER BED IN FRONT OF PERCEPTIVE	39.92
TOTAL FOR: PLAIN	WELL ACE HARDWARE		749.74
004870	RIGHT WAY CONTROL (	WEED MGT SPECIA)	
	1181	WEED MANAGEMENT	1,489.00
	1182	WEED CONTROL @ DPS	200.00
TOTAL FOR: RIGHT	WAY CONTROL (WEED M	GT SPECIA)	1,689.00
	Dloinwo	Il Ace Hardware	
004885	Flairiwe	II ACE Haldwale	
	5226	WR - CAULK, ISOPRPYL ALC, TRIPLE ACTION 4M	67.96
TOTAL FOR:	Plainwell Ace H	lardware	67.96
004902	BLOOM SLUGGETT PC		
	20308	APRIL 2020 ATTORNEY FEES	2,370.00
TOTAL FOR: BLOO	M SLUGGETT PC		2,370.00

TOTAL - ALL VENDORS 37,789.94

### **INVOICE AUTHORIZATION**

### **Person Compiling Report**

I verify that to the best of my knowledge the attached invoice listing is accurate and the procedures in place to compile this invoice listing has been followed.

Insert Signature:

Amanda Kersten

Digitally signed by Amanda Kersten DN: cn=Amanda Kersten, o=City of Plainwell, ou=City Hall, email=akersten @plainwell.org, c=US Date: 2020.05.21 12:44:01 -04'00'

### Brian Kelley, City Clerk/Treasurer

I verify that I have reviewed the expenditures attributed to my department and to the best of my knowledge the attached invoice listing is accurate and complies with the City's purchasing policy.

Insert Signature:

Brian Kelley Date: 2020.05.22

Digitally signed by Brian 12:57:48 -04'00'

### Bryan Pond, Water Renewal Plant Supt.

I verify that I have reviewed the expenditures attributed to my department and to the best of my knowledge the attached invoice listing is accurate and complies with the City's purchasing policy.

Insert Signature:

### Bill Bomar, Public Safety Director

I verify that I have reviewed the expenditures attributed to my department and to the best of my knowledge the attached invoice listing is accurate and complies with the City's purchasing policy.

Insert Signature:

Bill Bomar Bomar Date: 2020.05.21

Digitally signed by Bill 13:52:40 -04'00'

### Bob Nieuwenhuis, Public Works Supt.

I verify that I have reviewed the expenditures attributed to my department and to the best of my knowledge the attached invoice listing is accurate and complies with the City's purchasing policy.

Insert Signature:

Robert Nieuwenhuis Date: 2020.05.21

Digitally signed by Robert Nieuwenhuis

### Erik J. Wilson, City Manager

I verify that I have reviewed the expenditures attributed to my department and to the best of my knowledge the attached invoice listing is accurate and complies with the City's purchasing policy.

Insert Signature:

Erik Wilson Wilson Date: 2020.05.22

Digitally signed by Erik 11:54:13 -04'00'

### CHECK REGISTER FOR CITY OF PLAINWELL CHECK DATE FROM 05/12/2020 - 05/20/2020

Check Date Bank Check	Vendor Name	Description	Amount
		_	
Bank CBGEN Chemical Bank			
Check Type: ACH Transaction			
•	) ALLEGAN COUNTY TREASURER	2019 DELINQUENT REAL TAXES COLLECTED 05/	6,276.88
05/18/2020 CBGEN 1756(A	) ALLEGAN COUNTY TREASURER	2019 REAL ESTATE TAX RECEIVED AFTER MARC_	14.95
		Total ACH Transaction:	6,291.83
Check Type: EFT Transfer - A	Automatic Payments		
05/12/2020 CBGEN 1753(E)	SILVERSCRIPT INSURANCE COMPANY	MAY 2020 RETIREE PRESCRIPTION COVERAGE	30.20
05/12/2020 CBGEN 1754(E	SILVERSCRIPT INSURANCE COMPANY	MAY 2020 RETIREE PRESCRIPTION COVERAGE -	30.20
05/18/2020 CBGEN 1757(E		APRIL 2020 CHEMICAL BANK FEES	161.65
		Total EFT Transfer:	222.05
Bank UBAP United Bank - Ge	eneral Checking		
Check Type: Paper Check - I	-		
05/12/2020 UBAP 15969	CONSUMERS ENERGY	ELECTRICITY THROUGH 04/30/2020	3,566.51
05/12/2020 UBAP 15970		1 DPW/WR INTERNET THROUGH 05/31/2020	114.98
05/12/2020 UBAP 15971	REPUBLIC SERVICES (RECYCLE)	RECYCLING SERVICES MAY 2020	2,593.50
05/14/2020 UBAP 15972	J & A AUTO LLC	2019 QUALITY STEEL TRAILER	1,999.00
05/18/2020 UBAP 15973	MICHIGAN GAS UTILIITIES CORP	GAS UTILITY THROUGH 05/06/2020	1,851.99
05/18/2020 UBAP 15974		1 CH PHONES/INTERNET/TV THROUGH 6/04/2	558.64
05/20/2020 UBAP 15976	PINE LAKE BOAT & MOTOR	9.9 TAHATSU BOAT MOTOR	2,580.00
		Total Paper Check:	13,264.62
REPORT TOTALS:			
Total of 12 Checks:			19,778.50
Less 0 Void Checks:			0.00
Total of 12 Disbursements:		=	19,778.50

### Off Cycle Payment Authorization

### Brian Kelley, City Clerk/Treasurer

I verify that I have reviewed the off-cycle payments listed above and to the best of my knowledge the listing is accurate and complies with the City's purchasing policy.

Insert Signature:

Digitally signed by Brian Brian Kelley Kelley Date: 2020.05.22 13:25:26 -04'00'

Erik J. Wilson, City Manager

I verify that I have reviewed the off-cycle payments listed above and to the best of my knowledge the listing is accurate and complies with the City's purchasing policy.

Insert Signature:

Erik Wilson Wilson Date: 2020.05.22

Digitally signed by Erik

thought you should know ...

Monday, May 11, 2020

This Thursday, May 14, the Board of Commissioners will take-up the enclosed resolution

authorizing the county administrator to purchase the equipment necessary to live stream Board

of Commissioners (BOC) meetings.

The current COVID 19-releated restrictions on gathering more than a few people in one

room has opened the entire matter of allowing our citizens to see and hear our meetings when

in person attendance is not possible.

The neighboring counties of Barry, Kalamazoo and Kent already provide some form of

live broadcasting or streaming of their BOC meetings. In addition, the nearby counties of

Calhoun and Muskegon do the same as do many cities and numerous churches.

From time to time, I have heard the comments of citizens who would like to attend and

observe BOC meetings but because our meeting schedule is during the day (2nd and 4th

Thursdays at 9am and 1pm) cannot attend. Even though we advertise and hold two evening

meetings a year, citizen attendance is even lower.

I thought you should know of this proposal in advance of the BOC's consideration.

Please don't hesitate to contact me should you have questions or concerns.

Sincerely,

Jim Storey, Chairperson

Allegan County Board of Commissioners: 616-848-9767.

Not prepared, produced or mailed at taxpayer expense.

### STATEOFMICHIGAN

### BOARD OF COMMISSIONERS OF THE COUNTY OF ALLEGAN

### INFORMATION SERVICES-PURCHASE AND INSTALL AUDIO/VIDEO EQUIPMENT AND SOFTWARE FOR LIVE STREAMING MEETINGS

WHEREAS, Allegan County is a geographically large entity with a modest-sized population spread through twenty-four (24) townships, nine (9) cities and two (2) villages; and

WHEREAS, modern business and household schedules may make it challenging for citizens to attend to attend, observe, and participate in meetings of their elected board; and

whereas; transparency and availability of the Board's operations may increase community engagement ratings in local government which, as reported through the recent citizen survey, demonstrated twenty percent (20%) reported having attended a local public meeting and nine percent (9%) reported having watched a local public meeting; and

WHEREAS, many Michigan county boards of commissioners broadcast or live stream its meetings including the bordering counties of Kent, Kalamazoo, and Barry; and

WHEREAS, the COVID-19 public health emergency requiring social distancing and shelter-in-place orders has brought to light barriers to attending traditional, in-person public meetings necessary for the conduct of the public's business; and

WHEREAS the advance of technology in recent years has yielded cost-effective methods for video-audio streaming of Board of Commissioner meetings with the residents its members are elected to represent and serve.

THEREFORE BE IT RESOLVED the Allegan County Board of Commissioners authorizes the purchase and installation of equipment and software for the purpose of live streaming Board of Commissioners and other County meetings emanating from the Board's chambers delivering quality video and audio that enables residents to clearly see and hear the meetings; and

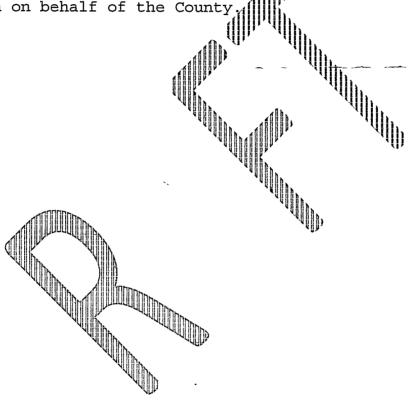
BE IT FURTHER RESOLVED the Board directs the County
Administrator to proceed with the acquisition of said equipment
in a manner which will include an initial timely installation
with the ability to phase in progressive system improvements and
will not interfere with other projects already approved for
2020; and

BE IT FURTHER RESOLVED that the County Administrator shall at least monthly report on the progress of the acquisition and installation; and

BE IT FURTHER RESOLVED concurrent with system deployment, the Board shall propose a live streaming and recording policy in coordination and consultation with the County Administrator, other elected officials, and county residents generally; and

BE IT FURTHER RESOLVED that the Executive Director of Finance is authorized to perform the necessary capital budget adjustments and fund balance transfers necessary to fund this initial project phase not to exceed \$10,000; and

BE IT FINALLY RESOLVED that the Board Chairperson and/or the County Administrator are authorized to sign any necessary documentation on behalf of the County









### Informational meeting postponed

As we continue to adjust to the evolving COVID-19 situation, EPA is taking the necessary steps to ensure that decisions about ongoing activities at Superfund sites are made with the health and safety of communities, EPA staff, state and tribal partners, and contractors as the priority.

Due to current state health advisories and public gathering restrictions, EPA will not be holding an informational meeting on the Trowbridge Dam Area at this time. We will periodically reassess this decision going forward.

### **Community Advisory Group (CAG)**

A CAG has been established as a forum to provide the community updates about EPA's work in and along the Kalamazoo River. The CAG typically meets the fourth Thursday of the month and meetings are currently being conducted virtually. Visit the CAG website for more information or sign up for email notifications at:

https://www.kalamazoorivercag.org/

### **Contact the EPA**

If you have any questions or comments, contact:

### **Diane Russell**

Community Involvement Coordinator 1300 Bluff St., Suite 140 Flint, MI 48504 989-395-3493, weekdays, 9:00 a.m. to 5:30 p.m. russell.diane@epa.gov

### For more information

You can learn more about the cleanup online at: https://response.epa.gov/trowbridgedam.

### PCB Cleanup to Begin Near Trowbridge Dam

### Allied Paper/Portage Creek/Kalamazoo River Site

Trowbridge Township, Michigan

May 2020

U.S. Environmental Protection Agency is working with NCR Corporation, Michigan Department of Natural Resources (MDNR), and Michigan Department of Environment, Great Lakes and Energy to remove PCB-contaminated sediment and soil along the Kalamazoo River near the Trowbridge Dam in Trowbridge Township.

The project will address a 2.4-mile area of PCB-contaminated sediment and soil immediately upstream of the Trowbridge Dam. This portion of the Kalamazoo River is in what EPA calls Area 4 of Operable Unit 5 (see map, Page 2) at the Allied Paper Inc./Portage Creek/Kalamazoo River Superfund site. The project may take three or more years to complete.

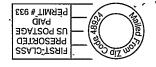
### Proposed cleanup

Workers are conducting surveying and sampling this spring to get ready for cleanup work starting next year to dredge sediment from the Kalamazoo River, dig up soil immediately adjacent to the river, stabilize riverbanks to prevent future contamination and erosion, and dispose of contaminated materials at an approved waste landfill. Fences will be put up and signs posted to keep people from being exposed to PCBs during the cleanup. Work crews will access the area at various locations along the river, but primarily from 26th Street. Once the contaminated material is removed, workers will test and monitor the area, fill excavated areas with clean material, and restore the area with native plants. EPA expects thousands of cubic yards of contaminated soil and sediment will be removed. Special precautions are being taken to protect public health during Coronavirus-related restrictions.

### Site history

This segment of Trowbridge Dam Area, a part of the Allied Paper Inc./
Portage Creek/ Kalamazoo River Superfund site, begins near the Lynx golf
course and follows the river west to the Trowbridge Dam (see map, Page 2).
It is almost entirely on land owned by MDNR, and is bordered by wetlands,
forested uplands, residences and undeveloped properties.

Between 1954 and the early 1970s, the area was contaminated by wastewater from the recycling process utilized by paper companies that recycled carbonless copy paper containing PCBs. In 1977, the MDNR issued a public health advisory regarding PCB contamination at the site and advised residents not to eat fish caught from the river. In August 1990, the Allied Paper/Portage Creek/Kalamazoo River Superfund site was placed on the National Priorities List, a roster of the nation's hazardous waste sites.





Environmental Protection United States

Community Information Office

Flint, MI 48504 1300 Bluff St., Suite 140

ՈՈւլլը:Խոնհիրումի գորի այդ արև անում ա

within Area 4) to be addressed by this project includes Subareas C, D, E, F & G on the figure.

PLAINWELL MI 49080-1370 TS NIAM N 112 CITY OF PLAINWELL BRIAN KELLEY CLERK

The segment of the Kalamazoo River contaminated with PCBs upstream of the Trowbridge Dam (called Operable Unit 5

ALLIED PAPER/PORTAGE CREEK/KALAMAZOO RIVER SITE: PCB Cleanup to Begin Near Trowbridge Dam

TROWBRIDGE OTSEGO DAM

### **Reports & Communications:**

### A. Resolution 2020-12 – Brownfield Redevelopment Loan

As part of the Mill Demolition Project, the city's matching funds will need to be financed. The Michigan Department of Environment, Great Lakes and Energy (EGLE) offers a loan program through with the city could request up to \$600,000 in loans fund, to be secured by the City's annual revenue sharing payments. The future development of the Mill property will be used to pay down the loan, which offers low interest costs and a deferred payment plan. The City needs to approve acceptance of the loan pursuant to the requirements of State Law and the original development plan.

**Recommended action:** Council should consider adopting a resolution approving acceptance of a Brownfield Redevelopment Loan related to the Mill Demolition Project.

### **Reminder of Upcoming Meetings**

- May 28, 2020 Allegan County Board of Commissioners 7:00pm
- June 3, 2020 Plainwell Planning Commission 7.00pm
- June 9, 2020 Plainwell DDA/BRA/TIFA Board 7:30am
- June 8, 2020 Plainwell City Council 7:00pm

### Non-Agenda Items / Materials Transmitted

- Report from Allegan County Board of Commissioners regarding live streaming.
- Report from EPA regarding PCB Cleanup near the Trowbridge Dam